

Appendix E: Bicycle/Pedestrian Counts

Cape Cod Commission Traffic Counting Report 2018 Counts Conducted 2009-2019













CAPE COD BICYCLE/PEDESTRIAN COUNTS

The Cape Cod Commission's Summer Traffic Counting Program performs bicycle and pedestrian counts at various multi-use path locations on Cape Cod as well as at numerous intersections during the course of recording turning movements. The data presented in this appendix include detailed data collected at Multi-Use Paths and simpler summary data collected at intersections. These data types are discussed below.

Multi-Use Path Data

Data collection techniques follow a uniform method used throughout the state, which includes distinguishing six specific categories of multi-use path users.

Each location is identified by a site code, listed on the data sheet as "BPSite#." All counts differentiate directional data using a two-letter abbreviation (EB = Eastbound, WB = Westbound, NB = Northbound, SB = Southbound). For user categories where helmets are applicable, calculations present the percent of users wearing a helmet. Boxes with blank values do not have applicable data.

The following descriptions explain the types of multi-use path users identified during the counts:

<u>Bicyclists</u>: These data include all users operating or contributing to the operation of a bicycle. A tandem bicycle operated by two people is counted as two bicyclists. A child being towed in a carrier is not considered a bicyclist. Some counts distinguish the number of helmeted bikers versus non-helmeted.

<u>Skaters</u>: Skaters are roller-skaters or in-line skaters. Some counts distinguish the number of helmeted bikers versus non-helmeted.

<u>Walkers</u>: This category includes all users walking on the multi-use path. This category may include people pushing a baby carriage or walking a pet (pets are not included in the count).

<u>Joggers</u>: This category includes all users jogging and running along the multi-use path.



<u>Child in Carrier</u>: This category refers to many different users. A Child in Carrier could be a child being pushed in a baby carriage, a child towed behind a bicycle in a carrier, or a child in a seat mounted to another bicycle (not a trailer).

Data are sorted by facility name. Please refer to the following examples to better understand user classification.







Two Bikers

Two Bikers

One Biker, one Child in Carrier



One Walker, one Child in Carrier



One Skater



One Biker, two Child in Carrier



Other



Other



Other



Intersection Data

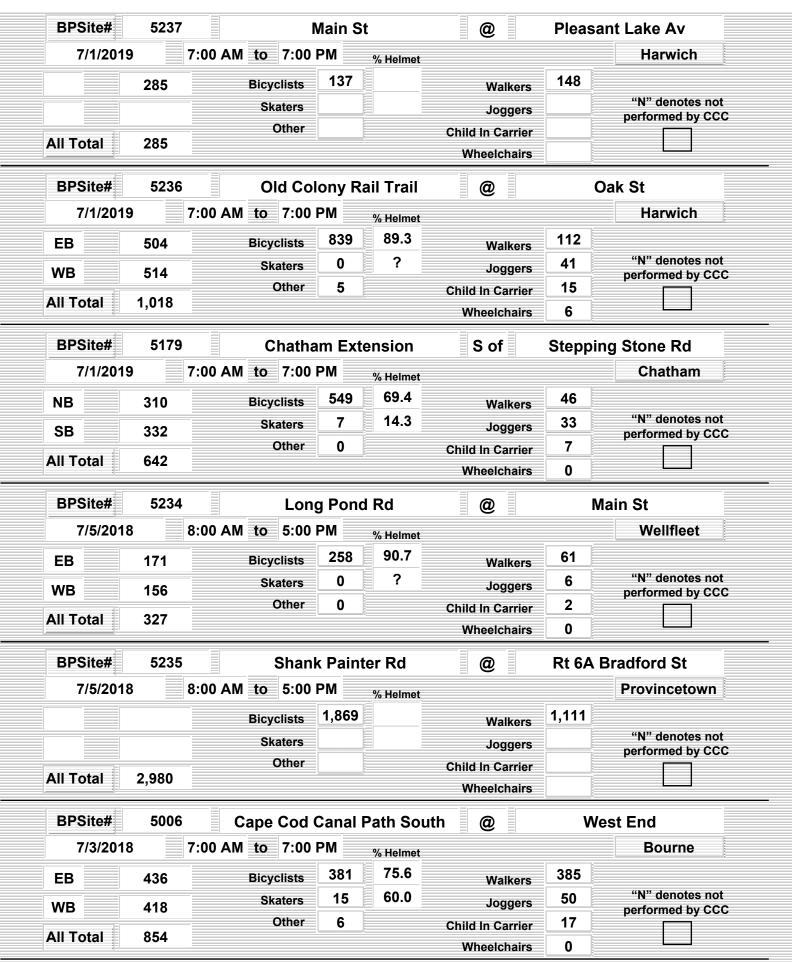
Cape Cod Commission staff perform a varying number of manual turning movement counts each year at intersections throughout Barnstable County. Observations are recorded typically starting at 4 p.m. and last for one and a half hours to two hours.

The data summarized in the appendix includes the following information:

- <u>Site Code</u>: unique identifier number for each intersection
- <u>Date/Time of Study</u>: shows day of week, date, and range of times when the data were collected.
- Bicycles Observed during Study Period
- Pedestrians Observed during Study Period
- <u>Estimated bikes/day</u>: this is a calculated value obtained by multiplying the hourly average number of bicyclists by 10.
- <u>Estimated pedestrians/day</u>: this is a calculated value obtained by multiplying the hourly average number of pedestrians by 10.

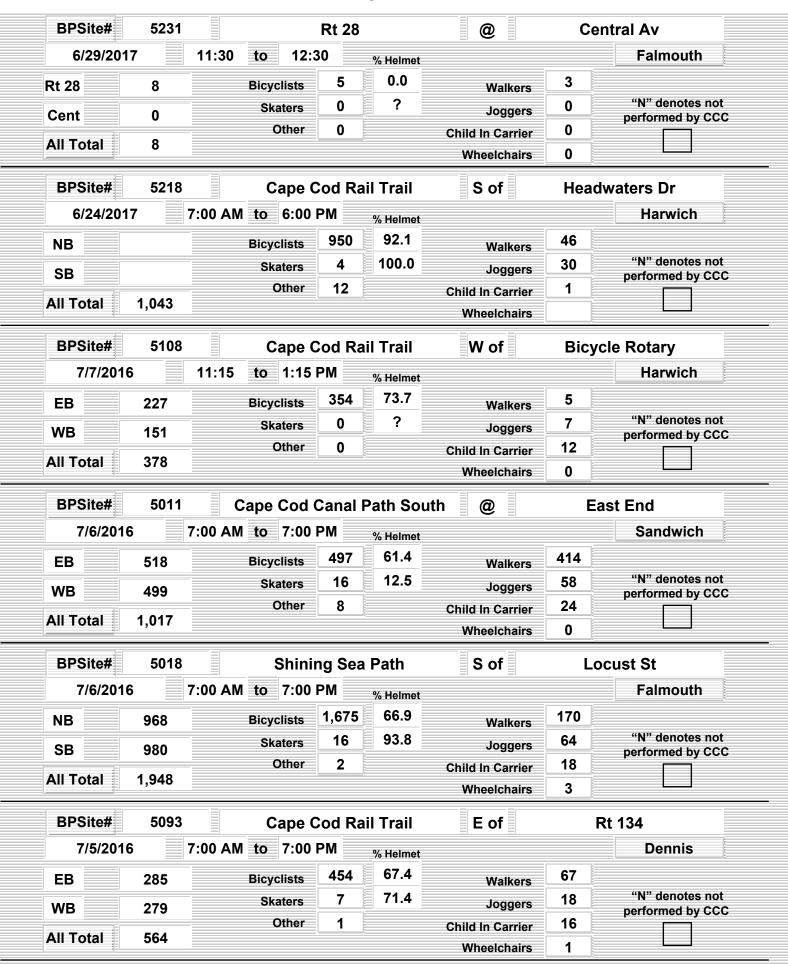
The data are grouped by town beginning with Bourne on the Upper Cape extending to Provincetown in the Outer Cape. Within each town the data are sorted alphabetically by major road.



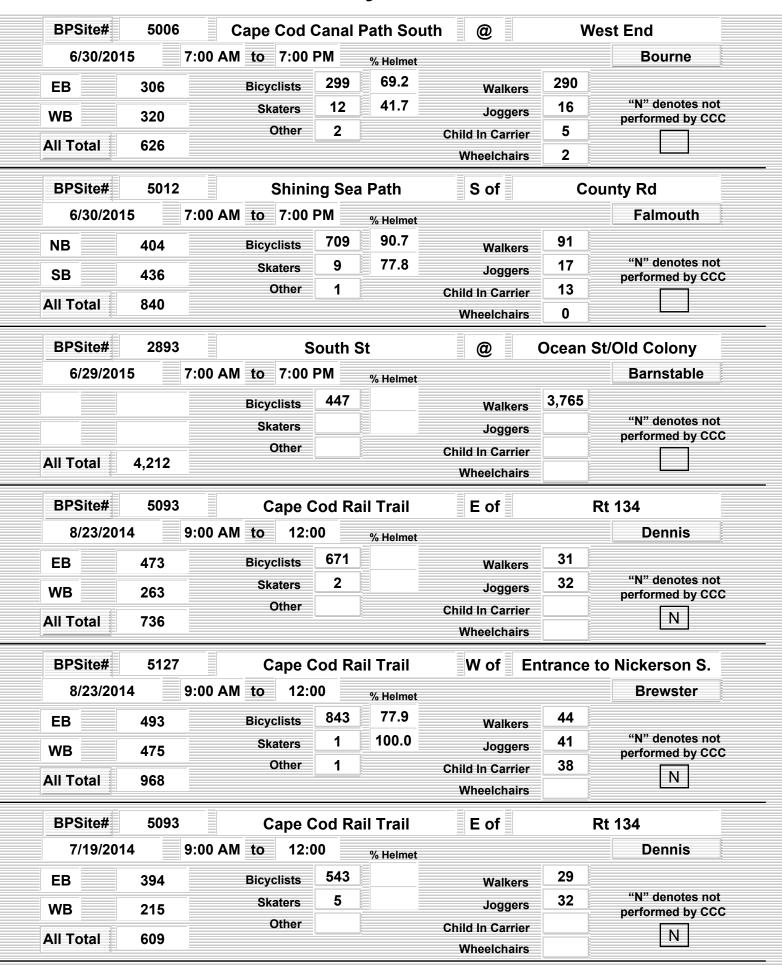


	5012	Shining	Sea Path	S of	С	ounty Rd
7/3/2018	7:0	0 AM to 7:00 PM	% Helmet			Falmouth
NB	439	Bicyclists 7:	32 71.7	Walkers	96	
			2 33.3	Joggers	64	"N" denotes not
SB	484		0	Child In Carrier	18	performed by CCC
All Total	923			Wheelchairs	1	
BPSite#	5170	Old Colon	y Rail Trail	E of		Rt 137
7/2/2018	7:0	0 AM to 7:00 PM	% Helmet			Chatham
ЕВ	474	Bicyclists 74	45 76.9	Walkers	104	
			6 31.3	Joggers	56	"N" denotes not
WB	473		2	Child In Carrier	24	performed by CCC
All Total	947			Wheelchairs	0	
BPSite#	5135	Cape Cod	Rail Trail	E of		Main St
7/2/2018		0 AM to 5:00 PM				Orleans
			% Helmet 801 88.3		183	Unicalis
EB	828			Walkers		"N" denotes not
WB	732			Joggers	42	performed by CCC
All Total 1	1,560	Other	2	Child In Carrier	30	
	,			Wheelchairs	0	
BPSite#	5152	Cape Cod	Rail Trail	S of	В	rackett Rd
8/9/2017	9:0	0 AM to 7:00 PM	% Helmet			Eastham
		Bicyclists 1,1	73.6	Walkers	66	
		Skaters	4 100.0	Joggers	43	"N" denotes not performed by CCC
		Other	2	01.11.11.0	0.4	perioritied by CCC
				Child in Carrier	31	
All Total 1	1,333		·	Child In Carrier Wheelchairs	31	
All Total 1 BPSite#	5134	Cape Cod	Rail Trail		31	Main St
	5134	Cape Cod 0 AM to 7:00 PM		Wheelchairs	31	Main St Orleans
BPSite# 7/22/2017	5134	0 AM to 7:00 PM	% Helmet	Wheelchairs W of	287	
BPSite# 7/22/2017 EB	5134	0 AM to 7:00 PM Bicyclists 2,0	% Helmet	Wheelchairs W of Walkers	287	Orleans "N" denotes not
BPSite# 7/22/2017	5134	0 AM to 7:00 PM Bicyclists 2,0 Skaters 1	% Helmet 054 83.1 0 100.0	Wheelchairs W of Walkers Joggers	287 59	Orleans
BPSite# 7/22/2017 EB WB	5134	0 AM to 7:00 PM Bicyclists 2,0 Skaters 1	% Helmet	Wheelchairs W of Walkers Joggers Child In Carrier	287	Orleans "N" denotes not
BPSite# 7/22/2017 EB WB	5134	0 AM to 7:00 PM Bicyclists 2,0 Skaters 1	% Helmet 054 83.1 0 100.0	Wheelchairs W of Walkers Joggers Child In Carrier Wheelchairs	287 59	Orleans "N" denotes not
BPSite# 7/22/2017 EB WB	5134	0 AM to 7:00 PM Bicyclists 2,0 Skaters 1 Other 2	% Helmet 054 83.1 0 100.0	Wheelchairs W of Walkers Joggers Child In Carrier	287 59	Orleans "N" denotes not
BPSite# 7/22/2017 EB WB All Total 2	5134 7:0 2,486 5093	0 AM to 7:00 PM Bicyclists 2,0 Skaters 1 Other 2	% Helmet 054 83.1 0 100.0	Wheelchairs W of Walkers Joggers Child In Carrier Wheelchairs	287 59	Orleans "N" denotes not performed by CCC
BPSite# 7/22/2017 EB WB All Total 2 BPSite# 7/6/2017	5134 7:0 2,486 5093 7:0	O AM to 7:00 PM Bicyclists 2,0 Skaters 1 Other 2 Cape Cod O AM to 7:00 PM	% Helmet 054 83.1 0 100.0 66	Wheelchairs W of Walkers Joggers Child In Carrier Wheelchairs E of	287 59	Orleans "N" denotes not performed by CCC
BPSite# 7/22/2017 EB WB All Total 2 BPSite# 7/6/2017 EB	5134 7:0 2,486 5093 7:0	O AM to 7:00 PM Bicyclists 2,0 Skaters 1 Other 2 Cape Cod O AM to 7:00 PM Bicyclists 1,4	% Helmet 054 83.1 0 100.0 66 Rail Trail	Wheelchairs W of Walkers Joggers Child In Carrier Wheelchairs E of Walkers	287 59 50	Orleans "N" denotes not performed by CCC Rt 134 Dennis "N" denotes not
BPSite# 7/22/2017 EB WB All Total 2 BPSite# 7/6/2017 EB	5134 7:0 2,486 5093 7:0	O AM to 7:00 PM Bicyclists 2,0 Skaters 1 Other 2 Cape Cod O AM to 7:00 PM Bicyclists 1,4 Skaters	% Helmet 054 83.1 0 100.0 66 Rail Trail % Helmet	Wheelchairs W of Walkers Joggers Child In Carrier Wheelchairs E of	287 59 50	Orleans "N" denotes not performed by CCC Rt 134 Dennis

BPSite# 522	0 Cape (Cod Rail Trail	Btw Lec	ount Hollow Rd &
7/6/2017	7:00 AM to 7:00	PM % Helmet		Wellfleet
NB 508 SB 437 All Total 945	Bicyclists Skaters Other	840	Walkers Joggers Child In Carrier Wheelchairs	"N" denotes not performed by CCC
BPSite# 523	0	Rt 6	Btw High	Head Rd & Stotts
7/6/2017	7:45 AM to 4:45	PM % Helmet		Truro
NB 112	Bicyclists	83	Walkers 1	75
SB 146	Skaters		Joggers	"N" denotes not performed by CCC
All Total 258	Other		Child In Carrier Wheelchairs	
BPSite# 521	3 Cape Cod	Canal Path Nort	h W of Herri	ng Run Recreation
7/5/2017	7:00 AM to 7:00	PM % Helmet		Bourne
EB 543	Bicyclists	827	Walkers 1:	39
WB 521	Skaters	38		4 "N" denotes not performed by CCC
All Total 1,064	Other	18	Child In Carrier 1	8 perioritied by CCC
All Total 1,004			Wheelchairs	
BPSite# 523	2 Shini 7:00 AM to 7:00	ng Sea Path PM _{% Helmet}	@ Lo	ocust St Parking Falmouth
NB 954	Bicyclists	1,800 67.6	Walkers 9	7
	Skatore	5 60.0		0 "N" denotes not
	Other	8		performed by CCC
All Total 2,004			Wheelchairs	
BPSite# 522	8	Rt 6	Btw Main	St & Cahoon Hollow
7/3/2017	8:00 AM to 5:00	PM % Helmet		Wellfleet
NB 87	Bicyclists	175	Walkers 2	7
SB 115	Skaters		Joggers	"N" denotes not performed by CCC
All Total 202	Other		Child In Carrier	
			Wheelchairs	
_	9	Rt 6	S of	Rt 6A
BPSite# 522				Truro
BPSite# 522 7/3/2017	8:00 AM to 5:00	PM % Helmet		Truro
		PM % Helmet 272	Walkers 3	2
7/3/2017	8:00 AM to 5:00	70 110111101	Walkers Joggers Child In Carrier	



BPSite#	5134		Cape C	od Rail	Trail	W of		Main St
7/5/201	6	7:00 AM	to 7:00 I	PM .	% Helmet			Orleans
ЕВ	428		Bicyclists	661	76.4	Walkers	148	
			Skaters	1	0.0	Joggers	43	"N" denotes not
WB	443		Other	0		Child In Carrier	17	performed by CCC
All Total	871					Wheelchairs	1	
BPSite#	5145		Cape C	od Rail	Trail	S of	Sa	moset Rd
8/15/20	15	11:00	to 12:0	0 ,	% Helmet			Eastham
NB	178		Bicyclists	250	86.0	Walkers	2	
SB	89		Skaters	11	100.0	Joggers	4	"N" denotes not
			Other			Child In Carrier		performed by CCC
All Total	267					Wheelchairs		N
BPSite#	5159		Cape C	od Rail	Trail	S of	LeCou	ınt Hollow Rd
8/3/201	5	10:15	to 11:4	5 ,	% Helmet			Wellfleet
			Bicyclists	243		Walkers	21	
			Skaters	1		Joggers	5	"N" denotes not
			Other			Child In Carrier	60	performed by CCC
All Total	330					Wheelchairs		
BPSite#	5104		Cape C	od Rail	Trail	W of	Lo	othrop Av
7/11/20	15	9:30 AM	to 12:3	iO	% Helmet			Harwich
ЕВ	371		Bicyclists	549	71.6	Walkers	20	
			Skaters	2	100.0	Joggers	19	"N" denotes not
WB	230		Other			Child In Carrier	11	performed by CCC
All Total	601							
						Wheelchairs		
BPSite#	5121		Cape C	od Rail	Trail			Rt 137
BPSite#		10:30	Cape C			Wheelchairs		Rt 137 Brewster
7/11/20	15	=	to 12:0	00	% Helmet	Wheelchairs S of		
7/11/20 NB	182	=	to 12:0	00 c		Wheelchairs S of Walkers	11	Brewster "N" denotes not
7/11/20	15	=	to 12:0	00	% Helmet 85.1	S of Walkers Joggers		Brewster "N" denotes not performed by CCC
7/11/20 NB	182	=	to 12:0 Bicyclists Skaters	348 6	% Helmet 85.1	Wheelchairs S of Walkers	11 21	Brewster "N" denotes not
7/11/20 NB SB	182 213	10:30	to 12:0 Bicyclists Skaters Other	348 6	% Helmet 85.1 100.0	S of Walkers Joggers Child In Carrier	11 21	Brewster "N" denotes not performed by CCC
7/11/20 NB SB All Total	182 213 395 5093	10:30	to 12:0 Bicyclists Skaters Other	348 6 2 Cod Rail	% Helmet 85.1 100.0	S of Walkers Joggers Child In Carrier Wheelchairs	11 21	Brewster "N" denotes not performed by CCC
7/11/20 NB SB All Total BPSite# 7/7/201	182 213 395 5093	10:30	to 12:0 Bicyclists Skaters Other Cape C	348 6 2 Cod Rail	% Helmet 85.1 100.0	S of Walkers Joggers Child In Carrier Wheelchairs E of	11 21	Brewster "N" denotes not performed by CCC N Rt 134
7/11/20 NB SB All Total BPSite# 7/7/201 EB	182 213 395 5093 5	10:30	to 12:0 Bicyclists Skaters Other	348 6 2 Cod Rail	% Helmet 85.1 100.0 Trail	S of Walkers Joggers Child In Carrier Wheelchairs E of Walkers	11 21 7	Brewster "N" denotes not performed by CCC N Rt 134 Dennis "N" denotes not
7/11/20 NB SB All Total BPSite# 7/7/201	182 213 395 5093	10:30	to 12:0 Bicyclists Skaters Other Cape C to 10:3 Bicyclists	348 6 2 Cod Rail	% Helmet 85.1 100.0 Trail	S of Walkers Joggers Child In Carrier Wheelchairs E of	11 21 7	Brewster "N" denotes not performed by CCC N Rt 134 Dennis



BPSite#	5127	Cape Cod Ra	ail Trail	W of Ent	rance	to Nickerson S.
7/19/2014		10:00 to 12:00	% Helmet			Brewster
EB	356	Bicyclists 656		Walkers	14	
WB	339	Skaters 2		Joggers	23	"N" denotes not
		Other		Child In Carrier		performed by CCC
All Total	695			Wheelchairs		N
BPSite#	5224	Cemetery	/ Rd	W of	C	onwell St
7/2/2014		7:00 AM to 9:00 AM	% Helmet			Provincetown
ЕВ	19	Bicyclists 6		Walkers	12	
WB		Skaters 0		Joggers	1	"N" denotes not performed by CCC
		Other 0		Child In Carrier	0	performed by CCC
All Total	19			Wheelchairs	0	
BPSite#	5224	Cemetery	/ Rd	W of	C	onwell St
7/2/2014		9:00 AM to 11:00	% Helmet			Provincetown
ЕВ	15	Bicyclists 13		Walkers	10	
WB	9	Skaters 0		Joggers	1	"N" denotes not
		Other 0		Child In Carrier	0	performed by CCC
All Total	24			Wheelchairs	0	
BPSite#	5224	Cemetery	/ Rd	W of	C	onwell St
7/2/2014		11:00 to 11:45	% Helmet			Provincetown
ЕВ	8	Bicyclists 5		Walkers	2	
		<u> </u>			_	"N" denotes not
WB		Skaters 1		Joggers	0	
WB		Skaters 1 Other 0		Joggers Child In Carrier	0	performed by CCC
WB All Total	8					
	8 5224	Other 0	r Rd	Child In Carrier	0	
All Total	5224	Other 0	/ Rd % Helmet	Child In Carrier Wheelchairs	0	performed by CCC
All Total BPSite#	5224	Other 0 Cemetery		Child In Carrier Wheelchairs	0	performed by CCC
All Total BPSite# 7/2/2014 EB	5224 67	Other 0 Cemetery 11:45 to 7:00 PM		Child In Carrier Wheelchairs W of	0 0 C	performed by CCC onwell St Provincetown "N" denotes not
All Total BPSite# 7/2/2014 EB WB	5224 67 77	Other 0 Cemetery 11:45 to 7:00 PM Bicyclists 90		Child In Carrier Wheelchairs W of Walkers	0 0 Co	performed by CCC onwell St Provincetown
All Total BPSite# 7/2/2014 EB	5224 67	Cemetery 11:45 to 7:00 PM Bicyclists 90 Skaters 1		Child In Carrier Wheelchairs W of Walkers Joggers	0 0 Co	performed by CCC onwell St Provincetown "N" denotes not
All Total BPSite# 7/2/2014 EB WB	5224 67 77	Cemetery 11:45 to 7:00 PM Bicyclists 90 Skaters 1 Other 0	% Helmet	Walkers Joggers Child In Carrier	0 0 Co 52 0 0	performed by CCC onwell St Provincetown "N" denotes not
All Total BPSite# 7/2/2014 EB WB All Total	5224 67 77 144 5222	Cemetery 11:45 to 7:00 PM Bicyclists 90 Skaters 1 Other 0	% Helmet	Walkers Joggers Child In Carrier Walkers Walkers Joggers Child In Carrier Wheelchairs	0 0 Co 52 0 0	performed by CCC onwell St Provincetown "N" denotes not performed by CCC
All Total BPSite# 7/2/2014 EB WB All Total BPSite#	5224 67 77 144 5222	Cemetery 11:45 to 7:00 PM Bicyclists 90 Skaters 1 Other 0 Conwell	% Helmet	Wheelchairs Wof Walkers Joggers Child In Carrier Wheelchairs N of	0 0 Co 52 0 0	performed by CCC onwell St Provincetown "N" denotes not performed by CCC
All Total BPSite# 7/2/2014 EB WB All Total BPSite# 7/2/2014 NB	5224 67 77 144 5222	Cemetery 11:45 to 7:00 PM Bicyclists 90 Skaters 1 Other 0 Conwell 9:00 AM to 11:00	% Helmet	Walkers Joggers Child In Carrier Walkers Joggers Child In Carrier Wheelchairs N of	0 0 52 0 0 1	performed by CCC Donwell St Provincetown "N" denotes not performed by CCC metary Rd Provincetown "N" denotes not
All Total BPSite# 7/2/2014 EB WB All Total BPSite# 7/2/2014	5224 67 77 144 5222	Cemetery 11:45 to 7:00 PM Bicyclists 90 Skaters 1 Other 0 Conwell 9:00 AM to 11:00 Bicyclists 92	% Helmet	Wheelchairs Wof Walkers Joggers Child In Carrier Wheelchairs N of	0 0 52 0 0 1 Cei	performed by CCC Donwell St Provincetown "N" denotes not performed by CCC metary Rd Provincetown

BPSite#	5222	Cor	nwell St	N of	Ce	metary Rd
7/2/2014		11:00 to 11:45	5 % He	lmet		Provincetown
NB	0	Bicyclists	20	Walkers	5	
		Skaters	0	Joggers	0	"N" denotes not
SB	26	Other	0	Child In Carrier	1	performed by CCC
All Total	26	<u></u>		Wheelchairs	0	
BPSite#	5222	Cor	nwell St	N of	Ce	metary Rd
7/2/2014		11:45 to 7:00 P	M % He	lmet		Provincetown
NB	167	Bicyclists	295	Walkers	131	
		Skaters	0	Joggers	5	"N" denotes not
SB	268	Other	1	Child In Carrier	3	performed by CCC
All Total	435			Wheelchairs	0	
BPSite#	5223	Province La	nds Rd (N	Moor's S of	Herrin	g Cove Beach
7/2/2014		7:00 AM to 7:00 P		''		Provincetown
NB	816	Bicyclists	978	Walkers	212	
SB		Skaters	0	Joggers	152	"N" denotes not
	543	Other	2	Child In Carrier	14	performed by CCC
All Total	1,359	=	·	Wheelchairs	1	
BPSite#	5199	Head of the	e Meadow	Trail E of	Hia	h Head Rd
6/30/201	4	7:00 AM to 7:00 P	M % He			Truro
EB	54	Bicyclists	87		13	
		Skaters	3	Walkers	10	"N" denotes not
WB	63	Other	0	Joggers Child In Carrier	3	performed by CCC
All Total	117			Wheelchairs	1	
BPSite#	5221	Rt 6A	Shore Rd			ts Crossing
6/30/201		9:00 AM to 7:00 P	NA E			Truro
			226 % He		86	11010
ЕВ	157	Bicyclists		Walkers		"N" denotes not
WB	183	Skaters Other	0	Joggers	25	performed by CCC
All Total	340	Other	1	Child In Carrier	2	
=======================================				Wheelchairs	0	
BPSite#	5159		od Rail Tra	ail S of	LeCou	int Hollow Rd
7/2/2013		7:00 AM to 7:00 P	M % He	elmet		Wellfleet
	CO 4	Bicyclists	1,013 77	7.6 Walkers	83	
NB	624					
		Skaters	9 100	0.0 Joggers	48	"N" denotes not
NB SB	550 1,174		9 100	Joggers Child In Carrier	48 17	"N" denotes not performed by CCC

	5220	Cape C	Cod Rail	Trail	Btw	Lecoui	nt Hollow Rd &
7/2/201	3	8:00 AM to 6:00	PM G	% Helmet			Wellfleet
NB SB	201 183	Bicyclists Skaters	336	69.9 100.0	Walkers Joggers	36 6	"N" denotes not performed by CCC
All Total	384	Other	1		Child In Carrier Wheelchairs	0	
BPSite#	5062	Old Townh	nouse R	oad Tra	il W of	West	Yarmouth Rd
7/1/201	3	7:00 AM to 7:00	PM a	% Helmet			Yarmouth
ЕВ	72	Bicyclists	15	53.3	Walkers	99	
WB	56	Skaters	4	0.0	Joggers	7	"N" denotes not performed by CCC
		Other	0		Child In Carrier	3	
All Total	128				Wheelchairs	0	
BPSite#	5093	Cape C	od Rail	Trail	E of		Rt 134
7/1/201	3	7:00 AM to 7:00	PM .	% Helmet			Dennis
ЕВ	316	Bicyclists	470	63.6	Walkers	96	
WB	304	Skaters	12	100.0	Joggers	27	"N" denotes not performed by CCC
		Other	1		Child In Carrier	14	performed by CCC
All Total	620				Wheelchairs	0	
BPSite#	5217	Na	uset Tra	ìil	W of		Bridge
8/13/201	2	7:30 AM to 3:30	PM G	% Helmet			Eastham
				^^ ^			
EB	442	Bicyclists	792	63.3	Walkers	294	
		Bicyclists Skaters	792 0	?	Walkers Joggers	294 36	"N" denotes not
WB	703						"N" denotes not performed by CCC
		Skaters	0		Joggers	36	
WB	703	Skaters Other	0	?	Joggers Child In Carrier	36 20 2	
WB All Total	703 1,145 5018	Skaters Other	0 1 ng Sea F	?	Joggers Child In Carrier Wheelchairs	36 20 2	performed by CCC
WB All Total BPSite#	703 1,145 5018	Skaters Other Shinir	0 1 ng Sea F	? Path	Joggers Child In Carrier Wheelchairs	36 20 2	performed by CCC
WB All Total BPSite# 7/3/2012	703 1,145 5018 2 1,103	Skaters Other Shinir 7:00 AM to 7:00	0 1 ng Sea F	? Path % Helmet	Joggers Child In Carrier Wheelchairs S of	36 20 2	performed by CCC OCUST St Falmouth "N" denotes not
BPSite# 7/3/2012 NB SB	703 1,145 5018 2 1,103 1,225	Skaters Other Shinin 7:00 AM to 7:00 Bicyclists	0 1 ng Sea F PM 1,999	? Path Helmet 65.2	Joggers Child In Carrier Wheelchairs S of Walkers	36 20 2 L	performed by CCC Ocust St Falmouth
WB All Total BPSite# 7/3/2012	703 1,145 5018 2 1,103	Skaters Other Shinir 7:00 AM to 7:00 Bicyclists Skaters	0 1 ng Sea F PM 1,999	? Path Helmet 65.2	Joggers Child In Carrier Wheelchairs S of Walkers Joggers	36 20 2 L 183 95	performed by CCC OCUST St Falmouth "N" denotes not
BPSite# 7/3/2012 NB SB	703 1,145 5018 2 1,103 1,225	Skaters Other Shinir 7:00 AM to 7:00 Bicyclists Skaters Other	0 1 ng Sea F PM 1,999	? Path % Helmet 65.2 64.3	Joggers Child In Carrier Wheelchairs S of Walkers Joggers Child In Carrier	36 20 2 L 183 95 22 0	performed by CCC OCUST St Falmouth "N" denotes not
All Total BPSite# 7/3/2012 NB SB All Total	703 1,145 5018 2 1,103 1,225 2,328	Skaters Other Shinir 7:00 AM to 7:00 Bicyclists Skaters Other	0 1 ng Sea F PM 7 1,999 28 1	? Path % Helmet 65.2 64.3	Joggers Child In Carrier Wheelchairs S of Walkers Joggers Child In Carrier Wheelchairs	36 20 2 L 183 95 22 0	performed by CCC Locust St Falmouth "N" denotes not performed by CCC
WB All Total BPSite# 7/3/2012 NB SB All Total BPSite#	703 1,145 5018 2 1,103 1,225 2,328	Skaters Other Shinir 7:00 AM to 7:00 Bicyclists Skaters Other Shinir 7:00 AM to 7:00	0 1 ng Sea F PM 7 1,999 28 1	? Path % Helmet 65.2 64.3	Joggers Child In Carrier Wheelchairs S of Walkers Joggers Child In Carrier Wheelchairs	36 20 2 L 183 95 22 0	performed by CCC Cocust St Falmouth "N" denotes not performed by CCC Outh End
WB All Total BPSite# 7/3/2012 NB SB All Total BPSite# 7/3/2012	703 1,145 5018 2 1,103 1,225 2,328 5029 2 1,411	Skaters Other Shinin 7:00 AM to 7:00 Bicyclists Skaters Other Shinin 7:00 AM to 7:00	0 1 ng Sea F PM 0 1,999 28 1	? Path % Helmet 65.2 64.3 Path Whelmet	Joggers Child In Carrier Wheelchairs S of Walkers Joggers Child In Carrier Wheelchairs @	36 20 2 L 183 95 22 0	performed by CCC OCUST ST Falmouth "N" denotes not performed by CCC Outh End Falmouth "N" denotes not
WB All Total BPSite# 7/3/2012 NB SB All Total BPSite# 7/3/2012	703 1,145 5018 2 1,103 1,225 2,328 5029	Skaters Other Shinir 7:00 AM to 7:00 Bicyclists Skaters Other Shinir 7:00 AM to 7:00 Bicyclists	0 1 ng Sea F 1,999 28 1 ng Sea F PM	? Path % Helmet 65.2 64.3 Path % Helmet 63.4	Joggers Child In Carrier Wheelchairs S of Walkers Joggers Child In Carrier Wheelchairs @ Walkers	36 20 2 L 183 95 22 0	performed by CCC OCUST ST Falmouth "N" denotes not performed by CCC Outh End Falmouth

BPSite#	5158	Cape	Cod Rail Trail	N of	Marco	ni Station Rd
7/2/2012	:	7:00 AM to 7:00	PM % Helmet			Wellfleet
SB	676	Bicyclists	1,271 75.9	Walkers	32	
		Skaters	6 33.3		44	"N" denotes not
NB	704	Other	0	Joggers	26	performed by CCC
All Total	1,380	Guici		Child In Carrier Wheelchairs	1	
BPSite#	5216		loor's Rd	S of	Herrin	g Cove Beach
7/2/2012		7:00 AM to 7:00	PM % Helmet	_' _'		Provincetown
NB		Bicyclists		Walkers		
		Skaters		Joggers		"N" denotes not
SB		Other		Child In Carrier		performed by CCC
All Total				Wheelchairs		
BPSite#	5215	Descio	ce Lands Trail	=======================================	loco D	oint Dd (C End)
			DM		kace Po	oint Rd (S End)
7/2/2012		7:00 AM to 7:00	/0 116111161			Provincetown
NB	184	Bicyclists	368 51.6	Walkers	12	
SB	233	Skaters	2 100.0	Joggers	24	"N" denotes not performed by CCC
AUT-4-1	447	Other	1	Child In Carrier	6	
All Total	417			Wheelchairs	4	
BPSite#	5018	Shini	ng Sea Path	S of	L	ocust St
7/12/201	1	7:00 AM to 7:00	PM % Helmet			Falmouth
NB	652	Bicyclists	1,200 70.6	Walkers	191	
SB	826	Skaters	22 77.3	Joggers	55	"N" denotes not
		Other				performed by CCC
All Take!	1 170			Child In Carrier	7	
All Total	1,478			Child In Carrier Wheelchairs		N
	•	Shini	ng Sea Path	Wheelchairs	3	
BPSite#	5018		ng Sea Path	Wheelchairs S of	3	ocust St
BPSite# 7/7/2011	5018	7:00 AM to 7:00	PM % Helmet	Wheelchairs S of	3 L	
BPSite#	5018	7:00 AM to 7:00 Bicyclists	PM % Helmet 2,016 75.0	Wheelchairs S of Walkers	3 L	ocust St Falmouth
BPSite# 7/7/2011	5018	7:00 AM to 7:00 Bicyclists Skaters	PM % Helmet 2,016 75.0 19 73.7	S of Walkers Joggers	177 67	ocust St
BPSite# 7/7/2011 NB SB	5018 1,242 1,047	7:00 AM to 7:00 Bicyclists	PM % Helmet 2,016 75.0 19 73.7	S of Walkers Joggers Child In Carrier	177 67 8	ocust St Falmouth "N" denotes not
BPSite# 7/7/2011 NB	5018 1,242	7:00 AM to 7:00 Bicyclists Skaters	PM % Helmet 2,016 75.0 19 73.7	S of Walkers Joggers	177 67	ocust St Falmouth "N" denotes not performed by CCC
BPSite# 7/7/2011 NB SB	5018 1,242 1,047	7:00 AM to 7:00 Bicyclists Skaters Other	PM % Helmet 2,016 75.0 19 73.7	S of Walkers Joggers Child In Carrier Wheelchairs	177 67 8 2	ocust St Falmouth "N" denotes not performed by CCC
BPSite# 7/7/2011 NB SB All Total	5018 1,242 1,047 2,289 5213	7:00 AM to 7:00 Bicyclists Skaters Other	PM % Helmet 2,016 75.0 19 73.7 Canal Path No	Wheelchairs S of Walkers Joggers Child In Carrier Wheelchairs Orth W of H	177 67 8 2	ocust St Falmouth "N" denotes not performed by CCC
BPSite# 7/7/2011 NB SB All Total BPSite#	5018 1,242 1,047 2,289 5213	7:00 AM to 7:00 Bicyclists Skaters Other Cape Cod	PM % Helmet 2,016 75.0 19 73.7 Canal Path No	Wheelchairs S of Walkers Joggers Child In Carrier Wheelchairs Orth W of H	177 67 8 2	ocust St Falmouth "N" denotes not performed by CCC N Run Recreation
BPSite# 7/7/2011 NB SB All Total BPSite# 7/5/2011 EB	5018 1,242 1,047 2,289 5213	7:00 AM to 7:00 Bicyclists Skaters Other Cape Cod 7:00 AM to 7:00	PM % Helmet 2,016 75.0 19 73.7 Canal Path No PM % Helmet	S of Walkers Joggers Child In Carrier Wheelchairs Orth W of H	177 67 8 2 erring	ocust St Falmouth "N" denotes not performed by CCC N Run Recreation Bourne "N" denotes not
BPSite# 7/7/2011 NB SB All Total BPSite# 7/5/2011	5018 1,242 1,047 2,289 5213	7:00 AM to 7:00 Bicyclists Skaters Other Cape Cod 7:00 AM to 7:00 Bicyclists	PM % Helmet 2,016 75.0 19 73.7 Canal Path No PM % Helmet 570 39.1	Wheelchairs S of Walkers Joggers Child In Carrier Wheelchairs Orth W of H	3 L 177 67 8 2 erring	ocust St Falmouth "N" denotes not performed by CCC N Run Recreation Bourne

	5011	Cape Cod Cai	nal Path Sou	ıth @	E	East End
7/18/201	0	7:00 AM to 7:00 PM	% Helmet			Sandwich
ЕВ	768	Bicyclists 8	15 71.5	Walkers	487	
			33 63.6	Joggers	50	"N" denotes not
WB	772		28	Child In Carrier	26	performed by CCC
All Total	1,540			Wheelchairs	1	[N]
BPSite#	5134	Cape Coo	d Rail Trail	W of		Main St
5/4/2010) <u> </u>	7:30 AM to 9:30 AM	% Helmet			Orleans
ЕВ	29	Bicyclists	20 85.0	Walkers	32	
WB	26	Skaters	0 ?	Joggers	3	"N" denotes not performed by CCC
		Other	0	Child In Carrier	0	
All Total	55			Wheelchairs	0	[N]
BPSite#	5134	Cape Coo	d Rail Trail	W of		Main St
5/4/2010)	3:45 PM to 5:15 PM	% Helmet			Orleans
ЕВ	19	Bicyclists	26 53.8	Walkers	8	
WB	17		0 ?	Joggers	0	"N" denotes not
		Other	1	Child In Carrier	1	performed by CCC
All Total	36			Wheelchairs	0	N
BPSite#	5134	Cape Coo	d Rail Trail	W of		Main St
5/1/2010) <u> </u>	7:00 AM to 6:30 PM	% Helmet			Orleans
ЕВ	661	Bicyclists 1,0	089 75.9	Walkers	177	
WB	656		3 100.0	Joggers	12	"N" denotes not
WAD	000					performed by CCC
		Other	9	Child In Carrier	21	
All Total	1,317	Other	9	Child In Carrier Wheelchairs	21 6	N
All Total BPSite#	1,317 5134		9 d Rail Trail		6	N Main St
	5134		d Rail Trail	Wheelchairs	6	
BPSite# 9/13/200	5134	Cape Coo 7:00 AM to 7:00 PM	d Rail Trail	Wheelchairs W of	6	Main St
BPSite# 9/13/200 EB	5134 9 530	Cape Coo 7:00 AM to 7:00 PM Bicyclists 8	d Rail Trail	Wheelchairs W of	6	Main St Orleans "N" denotes not
BPSite# 9/13/200 EB WB	5134 9 530 526	Cape Coc 7:00 AM to 7:00 PM Bicyclists 8 Skaters 1	d Rail Trail % Helmet 56 76.9	Wheelchairs W of	139	Main St Orleans "N" denotes not performed by CCC
BPSite# 9/13/200 EB	5134 9 530	Cape Coc 7:00 AM to 7:00 PM Bicyclists 8 Skaters 1	76.9 100.0	Wheelchairs W of Walkers Joggers	139 27	Main St Orleans "N" denotes not
BPSite# 9/13/200 EB WB	5134 9 530 526	7:00 AM to 7:00 PM Bicyclists 8 Skaters 1 Other	76.9 100.0	Wheelchairs W of Walkers Joggers Child In Carrier	139 27 7 2	Main St Orleans "N" denotes not performed by CCC
BPSite# 9/13/200 EB WB All Total	5134 9 530 526 1,056	7:00 AM to 7:00 PM Bicyclists 8 Skaters 1 Other	Hail Trail #Helmet 56 76.9 17 100.0 8 Sea Path	Wheelchairs W of Walkers Joggers Child In Carrier Wheelchairs	139 27 7 2	Main St Orleans "N" denotes not performed by CCC
BPSite# 9/13/200 EB WB All Total BPSite# 8/22/200	5134 9 530 526 1,056 5212	Cape Coordinate Coordi	### Rail Trail ####################################	Wheelchairs W of Walkers Joggers Child In Carrier Wheelchairs N of	139 27 7 2	Main St Orleans "N" denotes not performed by CCC N
BPSite# 9/13/200 EB WB All Total BPSite# 8/22/200 NB	5134 9 530 526 1,056 5212 9 859	Cape Coc 7:00 AM to 7:00 PM Bicyclists 8 Skaters Other Shining 7:00 AM to 7:00 PM Bicyclists 1,;	### Rail Trail ###################################	Wheelchairs W of Walkers Joggers Child In Carrier Wheelchairs N of Walkers	139 27 7 2	Main St Orleans "N" denotes not performed by CCC N Dock Rd Falmouth "N" denotes not
BPSite# 9/13/200 EB WB All Total BPSite# 8/22/200	5134 9 530 526 1,056 5212	Cape Coc 7:00 AM to 7:00 PM Bicyclists 8 Skaters Other Shining 7:00 AM to 7:00 PM Bicyclists 1,3	### Rail Trail ###################################	Wheelchairs W of Walkers Joggers Child In Carrier Wheelchairs N of	139 27 7 2 Ole	Main St Orleans "N" denotes not performed by CCC N d Dock Rd Falmouth

Time	BPSite#	5108	Cape C	od Rail Trail	W of	Bicy	cle Rotary
WB 216	7/7/2009		11:15 to 1:15 l	PM % Helmet			Harwich
WB 216	EB	222	Bicvclists	426 67.6	Walkors	4	
All Total 438				7 0.0		1	
BPSite# 5127 Cape Cod Rail Trail W of Entrance to Nickerson S. 7/7/2009 1:45 PM to 3:45 PM %, Helmet Brewster EB			Other				performed by CCC
T/7/2009	All Total	438	:			0	
EB	BPSite#	5127	Cape C	od Rail Trail	W of En	trance	to Nickerson S.
WB	7/7/2009	1	:45 PM to 3:45 I	PM % Helmet			Brewster
WB	ЕВ	148	Bicyclists	302 66.2	Walkers	7	
BPSite# 5115 Cape Cod Rail Trail N of Rt 124 (N End)	WR	172	Skaters	0 ?	Joggers	9	
BPSite# 5115 Cape Cod Rail Trail N of Rt 124 (N End)			Other		Child In Carrier		performed by CCC
T/6/2009	All Total	320			Wheelchairs	2	
NB 358	BPSite#	5115	Cape C	od Rail Trail	N of	Rt 1	24 (N End)
SB 318	7/6/2009		12:00 to 4:00 l	PM % Helmet			Harwich
SB 318	NB	358	Bicyclists	613	Walkers	30	
All Total 676 BPSite# 5018				20		13	
BPSite# 5018 Shining Sea Path S of Locust St			Other				performed by CCC
Solution	All Total	676	•	-	Wheelchairs	0	
NB 239 Bicyclists 283 74.9 Walkers 139							
SB 249 Skaters 43 46.5 Joggers 21 "N" denotes not performed by CCC N	BPSite#	5018	Shinir	ng Sea Path	S of	L	ocust St
SB 249				DM	S of	L	
All Total	5/12/2009	7	7:00 AM to 7:00 I	PM % Helmet			
BPSite# 5018 Shining Sea Path S of Locust St	5/12/2009 NB	239	7:00 AM to 7:00 l	PM % Helmet 283 74.9	Walkers	139	Falmouth "N" denotes not
Second S	5/12/2009 NB SB	239 249	7:00 AM to 7:00 l Bicyclists Skaters	PM % Helmet 283 74.9	Walkers Joggers	139	Falmouth "N" denotes not performed by CCC
NB	5/12/2009 NB SB	239 249	7:00 AM to 7:00 l Bicyclists Skaters	PM % Helmet 283 74.9	Walkers Joggers Child In Carrier	139	Falmouth "N" denotes not performed by CCC
NB	5/12/2009 NB SB All Total	239 249 488	7:00 AM to 7:00 l Bicyclists Skaters Other	PM % Helmet 283 74.9 43 46.5	Walkers Joggers Child In Carrier Wheelchairs	139 21 2	Falmouth "N" denotes not performed by CCC
SB 238 Skaters 23 60.9 Joggers 41 "N" denotes not performed by CCC N	5/12/2009 NB SB All Total BPSite#	239 249 488 5018	7:00 AM to 7:00 l Bicyclists Skaters Other	PM % Helmet 283 74.9 43 46.5 ng Sea Path	Walkers Joggers Child In Carrier Wheelchairs	139 21 2	Falmouth "N" denotes not performed by CCC N ocust St
All Total 479 Child In Carrier Wheelchairs 4 BPSite# 5018 Shining Sea Path S of Locust St 7/2/2008 7:00 AM to 7:00 PM % Helmet Falmouth NB 605 Bicyclists 936 60.1 Walkers SB 561 Skaters 43 20.9 Joggers 57 "N" denotes not performed by CCC Other Child In Carrier	5/12/2009 NB SB All Total BPSite# 5/9/2009	239 249 488 5018	Shinir 2:00 AM to 7:00 I	PM % Helmet 283 74.9 43 46.5 ng Sea Path PM % Helmet	Walkers Joggers Child In Carrier Wheelchairs	139 21 2	Falmouth "N" denotes not performed by CCC N ocust St
BPSite# 5018 Shining Sea Path S of Locust St	5/12/2009 NB SB All Total BPSite# 5/9/2009 NB	239 249 488 5018 7	Shinir 7:00 AM to 7:00 I Bicyclists Skaters Other Shinir 7:00 AM to 7:00 I Bicyclists	PM % Helmet 283 74.9 43 46.5 ng Sea Path PM % Helmet 264 70.8	Walkers Joggers Child In Carrier Wheelchairs S of	139 21 2 L	Falmouth "N" denotes not performed by CCC N ocust St Falmouth "N" denotes not
7/2/2008 7:00 AM to 7:00 PM % Helmet Falmouth NB 605 Bicyclists 936 60.1 Walkers 126 SB 561 Skaters 43 20.9 Joggers 57 "N" denotes not performed by CCC Child In Carrier	5/12/2009 NB SB All Total BPSite# 5/9/2009 NB SB	239 249 488 5018 7 241 238	2:00 AM to 7:00 I Bicyclists Skaters Other Shinin 2:00 AM to 7:00 I Bicyclists Skaters	PM % Helmet 283 74.9 43 46.5 ng Sea Path PM % Helmet 264 70.8	Walkers Joggers Child In Carrier Wheelchairs S of Walkers Joggers	139 21 2 L	Falmouth "N" denotes not performed by CCC N Ocust St Falmouth "N" denotes not performed by CCC
NB 605 Bicyclists 936 60.1 Walkers 126 SB 561 Skaters 43 20.9 Joggers 57 "N" denotes not performed by CCC Other Child In Carrier	5/12/2009 NB SB All Total BPSite# 5/9/2009 NB SB	239 249 488 5018 7 241 238	2:00 AM to 7:00 I Bicyclists Skaters Other Shinin 2:00 AM to 7:00 I Bicyclists Skaters	PM % Helmet 283 74.9 43 46.5 ng Sea Path PM % Helmet 264 70.8	Walkers Joggers Child In Carrier Wheelchairs S of Walkers Joggers Child In Carrier	139 21 2 L	Falmouth "N" denotes not performed by CCC N Ocust St Falmouth "N" denotes not performed by CCC
NB 605 Bicyclists 936 60.1 Walkers 126 SB 561 Skaters 043 20.9 Joggers 57 "N" denotes not performed by CCC Child In Carrier	5/12/2009 NB SB All Total BPSite# 5/9/2009 NB SB All Total	239 249 488 5018 7 241 238 479	Shinir Sicyclists Skaters Other Shinir Shinir Skaters Other Converted to the property of	PM % Helmet 283 74.9 43 46.5 ng Sea Path PM % Helmet 264 70.8 23 60.9	Walkers Joggers Child In Carrier Wheelchairs S of Walkers Joggers Child In Carrier Wheelchairs	139 21 2 L 147 41	Falmouth "N" denotes not performed by CCC N ocust St Falmouth "N" denotes not performed by CCC
SB 561 Skaters 43 20.9 Joggers 57 "N" denotes not performed by CCC	5/12/2009 NB SB All Total BPSite# 5/9/2009 NB SB All Total BPSite#	239 249 488 5018 7 241 238 479	Shinir Bicyclists Skaters Other Shinir Skaters Other Shinir Skaters Other Skaters Skaters Other	PM % Helmet 283 74.9 43 46.5 ng Sea Path PM % Helmet 264 70.8 23 60.9 ng Sea Path	Walkers Joggers Child In Carrier Wheelchairs S of Walkers Joggers Child In Carrier Wheelchairs	139 21 2 L 147 41	Falmouth "N" denotes not performed by CCC N ocust St Falmouth "N" denotes not performed by CCC N ocust St
Other Child In Carrier	5/12/2009 NB SB All Total BPSite# 5/9/2009 NB SB All Total BPSite# 7/2/2008	239 249 488 5018 7 241 238 479 5018	Shinir 2:00 AM to 7:00 I Bicyclists Skaters Other Shinir 7:00 AM to 7:00 I Bicyclists Skaters Other Shinir 7:00 AM to 7:00 I	PM % Helmet 283 74.9 43 46.5 ng Sea Path PM % Helmet 264 70.8 23 60.9 ng Sea Path PM % Helmet	Walkers Joggers Child In Carrier Wheelchairs S of Walkers Joggers Child In Carrier Wheelchairs S of	139 21 2 L 147 41	Falmouth "N" denotes not performed by CCC N ocust St Falmouth "N" denotes not performed by CCC N ocust St
	5/12/2009 NB SB All Total BPSite# 5/9/2009 NB SB All Total BPSite# 7/2/2008 NB	239 249 488 5018 7 241 238 479 5018 7	Shinir 2:00 AM to 7:00 I Bicyclists Skaters Other Shinir 2:00 AM to 7:00 I Bicyclists Skaters Other Shinir 2:00 AM to 7:00 I Bicyclists Skaters Other	PM % Helmet 283 74.9 43 46.5 ng Sea Path PM % Helmet 264 70.8 23 60.9 ng Sea Path PM % Helmet 936 60.1	Walkers Joggers Child In Carrier Wheelchairs S of Walkers Joggers Child In Carrier Wheelchairs S of	139 21 2 L 147 41 4	Falmouth "N" denotes not performed by CCC N ocust St Falmouth "N" denotes not performed by CCC N ocust St Falmouth "N" denotes not performed by CCC
All Total 1,166 Wheelchairs 4	5/12/2009 NB SB All Total BPSite# 5/9/2009 NB SB All Total BPSite# 7/2/2008 NB SB	239 249 488 5018 7 241 238 479 5018 7 605	Shinir Shinir C:00 AM to 7:00 I Bicyclists Shinir C:00 AM to 7:00 I Bicyclists Skaters Other Shinir C:00 AM to 7:00 I Bicyclists Skaters Skaters Skaters Skaters Skaters Skaters	PM % Helmet 283 74.9 43 46.5 ng Sea Path PM % Helmet 264 70.8 23 60.9 ng Sea Path PM % Helmet 936 60.1	Walkers Joggers Child In Carrier Wheelchairs S of Walkers Joggers Child In Carrier Wheelchairs S of Walkers Joggers Child In Carrier Wheelchairs	139 21 2 L 147 41 4	Falmouth "N" denotes not performed by CCC N ocust St Falmouth "N" denotes not performed by CCC N ocust St Falmouth "N" denotes not performed by CCC

BPSite#	5029		Shinii	ng Sea Path	@	S	outh End
7/2/2008	8	7:00 AM	to 7:00	PM % Helmet			Falmouth
SB NB All Total	944 821 1,765		Bicyclists Skaters Other	1,401 61.5 42 35.7	Walkers Joggers Child In Carrier Wheelchairs	256 66 0	"N" denotes not performed by CCC
BPSite# 7/1/2008	5093 8	=	Cape C to 7:00	Cod Rail Trail PM % Helmet	E of		Rt 134 Dennis
ЕВ	527		Bicyclists	955 61.0	Walkers	80	
WB	545		Skaters Other	15 33.3	Joggers	21	"N" denotes not performed by CCC
All Total	1,072		Other		Child In Carrier Wheelchairs	1	
BPSite#	5134		Cape C	Cod Rail Trail	W of		Main St
BPSite# 7/5/200		=	Cape C		W of		Main St Orleans
		=	to 7:00 Bicyclists	PM % Helmet	Walkers	220	Orleans
7/5/200	7	=	to 7:00 Bicyclists Skaters	PM % Helmet	Walkers Joggers	228	
7/5/200°	7 372	=	to 7:00 Bicyclists	PM % Helmet	Walkers	228	Orleans "N" denotes not
7/5/200° EB WB	7 372 385	7:00 AM	to 7:00 Bicyclists Skaters Other	PM % Helmet	Walkers Joggers Child In Carrier	228	Orleans "N" denotes not
7/5/200 EB WB All Total	7 372 385 757 5093	7:00 AM	to 7:00 Bicyclists Skaters Other	PM % Helmet 509 20 Cod Rail Trail	Walkers Joggers Child In Carrier Wheelchairs	228	Orleans "N" denotes not performed by CCC
7/5/200 EB WB All Total BPSite#	7 372 385 757 5093	7:00 AM	to 7:00 Bicyclists Skaters Other	PM % Helmet 509 20 Cod Rail Trail	Walkers Joggers Child In Carrier Wheelchairs	228 121	Orleans "N" denotes not performed by CCC

Site Code Bicycle & Pedestrian Counts from Intersection Data
Barnstable Main St (Hyannis) E-W @ Lewis Bay Rd / Camp St
Date/Time of Study Tue 7/7/09 7:00 - 9:00 Bicycles Observed during Study Period Tue 7/7/09 7:00 - 9:00 Tue 7/7/09 7:00 - 9:00 Bicycles Observed during Study Period Tue 7/7/09 7:00 - 9:00 Bicycles Observed during Study Period Tue 7/7/09 7:00 - 9:00 Bicycles Observed during Study Period Tue 7/7/09 7:00 - 9:00 Tue 7/7/09 7:00 - 9:00 Bicycles Observed during Study Period Tue 7/7/09 7:00 - 9:00 Tue 7/7/09 7:00 - 9:00 Bicycles Observed during Study Period Tue 7/7/09 7:00 - 9:00 Bicycles Observed during Study Period Tue 7/7/09 7:00 - 9:00
Barnstable Main St (Hyannis) E-W @ Lewis Bay Rd / Camp St
Date/Time of Study Wed 7/8/09 14:00 - 18:00 Bicycles Observed during Study Period
2821 Barnstable Rt 28 E-W @ Yarmouth Rd
Date/Time of Study Sat 7/11/09 11:00 - 13:00 Bicycles Observed during Study Period 15 Pedestrians Observed during Study Period 15 Pedestrians Observed during Study Period 15 Pedestrians Observed during Study Period 55 Estimated bikes/day 75 Pedestrians/day 75
2865 Barnstable Yarmouth Rd N-S @ Main St (Hyannis)
Date/Time of Study Tue 7/14/09 7:00 - 9:00 Bicycles Observed during Study Period Tue 7/14/09 7:00 - 9:00 Bicycles Observed during Study Period Tue 7/14/09 7:00 - 9:00 Bicycles Observed during Study Period Tue 7/14/09 7:00 - 9:00 Bicycles Observed during Study Period Tue 7/14/09 7:00 - 9:00 Tue 7/14/09 7:00 - 9:00 Tue 7/14/09 7:00 - 9:00 Bicycles Observed during Study Period Tue 7/14/09 7:00 - 9:00 Tue 7/14/09 7:00 - 9:00 Tue 7/14/09 7:00 - 9:00
2865 Barnstable Yarmouth Rd N-S @ Main St (Hyannis)
Date/Time of Study Tue 7/14/09 16:00 - 17:30 Bicycles Observed during Study Period 53 Pedestrians Observed during Study Period 53 Pedestrians Observed during Study Period 53 Estimated bikes/day 553 pedestrians/day 553
Barnstable Main St (Hyannis) E-W @ Center St
Date/Time of Study Tue 7/14/09 16:00 - 17:30 Bicycles Observed during Study Period
2823 Barnstable Yarmouth Rd N-S @ Camp (S of Rt 28)
Date/Time of Study Wed 7/15/09 7:00 - 9:00 Bicycles Observed during Study Period Pedestrians Observed during Study Period Estimated bikes/day Estimated bikes/day Pedestrians/day
2823 Barnstable Yarmouth Rd N-S @ Camp (S of Rt 28)
Date/Time of Study Wed 7/15/09 16:00 - 17:30 Bicycles Observed during Study Period Pedestrians Observed during Study Period Estimated bikes/day Estimated bikes/day 0 0 0 0 0 0 0 0 0
Barnstable Main St (Hyannis) E-W @ Center St
Date/Time of Study Thu 7/16/09 7:00 - 9:00 Bicycles Observed during Study Period 66 Pedestrians Observed during Study Period 51 Pedestrians Observed during Study Period 52 Pedestrians Observed during Study Period 53 Estimated bikes/day 925
2823 Barnstable Yarmouth Rd N-S @ Camp (S of Rt 28)
Date/Time of Study Sat 7/18/09 11:00 - 13:00 Bicycles Observed during Study Period 3 Pedestrians Observed during Study Period 17 Estimated bikes/day 15 Estimated bikes/day Pedestrians/day 85
2865 Barnstable Yarmouth Rd N-S @ Main St (Hyannis)
Date/Time of Study Sat 7/18/09 11:00 - 13:00 Bicycles Observed during Study Period 37 Pedestrians Observed during Study Period 57 Estimated bikes/day 185 Pedestrians/day 285

Site Code Bicycle & Pedestrian Counts from Intersection Data
3810 Barnstable Yarmouth Rd N-S @ Old Yarmouth Rd Date/Time of Study Tue 7/21/09 7:00 - 9:00 Bicycles Observed during Study Period Pedestrians Observed during Study Period Dikes/day 0 pedestrians/day
3810 Barnstable Yarmouth Rd N-S @ Old Yarmouth Rd Date/Time of Study Tue 7/21/09 16:00 - 17:30 Bicycles Observed during Study Period Pedestrians Observed during Study Period Dikes/day 0 pedestrians/day
3811 Barnstable Yarmouth Rd N-S @ Rosary Ln Date/Time of Study Thu 7/23/09 7:00 - 9:00 Bicycles Observed during Study Period 1 Pedestrians Observed during Study Period 0 Estimated bikes/day 5 pedestrians/day 0
3811 Barnstable Yarmouth Rd N-S @ Rosary Ln Date/Time of Study Fri 7/24/09 16:00 - 17:30 Bicycles Observed during Study Period
3809 Barnstable Rt 28 E-W @ Mary Dunn Way Date/Time of Study Sat 7/25/09 11:00 - 13:00 Bicycles Observed during Study Period 27 Pedestrians Observed during Study Period 13 Estimated bikes/day 135 Pedestrians/day 65
Rt 28 E-W @ Mary Dunn Way Date/Time of Study Wed 7/29/09 7:00 - 9:00 Bicycles Observed during Study Period 21 Pedestrians Observed during Study Period 11 Estimated bikes/day 105 Pedestrians/day 55
Rt 28 E-W @ Mary Dunn Way Date/Time of Study Wed 7/29/09 16:00 - 17:30 Bicycles Observed during Study Period 22 Pedestrians Observed during Study Period 8 Estimated bikes/day 147 pedestrians/day 53
Barnstable Rt 28 E-W @ Yarmouth Rd Date/Time of Study Thu 7/30/09 7:00 - 9:00 Bicycles Observed during Study Period 15 Pedestrians Observed during Study Period 17 Estimated bikes/day 75 Estimated pedestrians/day 85
Barnstable Rt 28 E-W @ Yarmouth Rd Date/Time of Study Thu 7/30/09 16:00 - 17:30 Bicycles Observed during Study Period Pedestrians Observed during Study Period Bickes/day Dedestrians/day
3810 Barnstable Yarmouth Rd N-S @ Old Yarmouth Rd Date/Time of Study Sat 8/1/09 11:00 - 13:00 Bicycles Observed during Study Period 18 Pedestrians Observed during Study Period 6 Estimated bikes/day 90 Estimated pedestrians/day 30
3811 Barnstable Yarmouth Rd N-S @ Rosary Ln Date/Time of Study Sat 8/1/09 11:00 - 13:00 Bicycles Observed during Study Period 4 Pedestrians Observed during Study Period 2 Estimated bikes/day 20 pedestrians/day 10

Site Code Bicycle & Pedestrian Counts from Intersection Data	
2921 Barnstable South St E-W @ Sea St	
Date/Time of Study Tue 8/18/09 7:00 - 9:00 Bicycles Observed during Study Period Pedestrians Observed during Study Period 71 Estimated bikes/day pedestrians/day 145 Estimated pedestrians/day	,]
2921 Barnstable South St E-W @ Sea St	
Date/Time of Study Tue 8/18/09 16:00 - 17:30 Bicycles Observed during Study Period 50 Pedestrians Observed during Study Period 49 Estimated bikes/day 51 Bicycles Observed during Study Period 52 Bicycles Observed during Study Period 50 Bicycles Observed 60 Bicycles Observed 60 Bicycles Observed 60 Bicycles Observed 60 Bicycles Observed 70	
2893 Barnstable South St N-S @ Ocean St/Old Colony Rd	
Date/Time of Study Wed 8/19/09 16:00 - 17:30 Bicycles Observed during Study Period 49 Pedestrians Observed during Study Period 555 Bicycles Observed 655 Bicycles Observed 655 Bicycles Observed 755 Bicycles Observe	7
1247 Barnstable Main St (Hyannis) E-W @ Barnstable Rd / Ocean St	
Thu 8/20/09 7:00 - 9:00 Bicycles Observed during Study Period 38 Pedestrians Observed during Study Period 193 Estimated bikes/day 190 Estimated bikes/day 190 Pedestrians/day 965	
1247 Barnstable Main St (Hyannis) E-W @ Barnstable Rd / Ocean St	
Thu 8/20/09 16:00 - 17:30 Bicycles Observed during Study Period 44 Pedestrians Observed during Study Period 539 Estimated bikes/day 293 Estimated bikes/day 293 pedestrians/day	3
1234 Barnstable W Main St E-W @ Strawberry Hill Rd	
Tue 9/29/09 16:00 - 17:00 Bicycles Observed during Study Period 8 Pedestrians Observed during Study Period 3 Estimated bikes/day 80 Estimated bikes/day 30]
2829 Barnstable Rt 28 E-W @ Strawberry Hill Rd	
Tue 9/29/09 16:00 - 17:00 Bicycles Observed during Study Period 2 Pedestrians Observed during Study Period 2 Estimated bikes/day 20 Estimated bikes/day 20 Pedestrians/day]
3813 Barnstable Rt 132 N-S @ Hinckley Rd	
Date/Time of Study Tue 11/24/09 16:00 - 17:00 Bicycles Observed during Study Period 4 Pedestrians Observed during Study Period 0 Estimated bikes/day 40 pedestrians/day]
3820 Barnstable Rt 132 E-W @ Nightingale Ln	
Date/Time of Study Tue 11/24/09 16:00 - 17:00 Bicycles Observed during Study Period Pedestrians Observed during Study Period Dikes/day Estimated bikes/day Dikes/day Divided the pedestrians/day]
1283 Barnstable Rt 28 E-W @ Cape Cod Mall Entrance	
Date/Time of Study Wed 4/7/10 16:00 - 17:00 Bicycles Observed during Study Period 3 Pedestrians Observed during Study Period 6 Estimated bikes/day 30 Estimated pedestrians/day 60]
3819 Barnstable Rt 28 E-W @ Hinckley Rd	
Date/Time of Study Wed 4/7/10 16:00 - 17:00 Bicycles Observed during Study Period 6 Pedestrians Observed during Study Period 8 Estimated bikes/day 60 pedestrians/day 80	

Site Code Bicycle & Pedestrian Counts from Intersection Data
3818 Barnstable Rt 28 E-W @ Nightingale Ln
Date/Time of Study Thu 4/8/10 16:00 - 17:00 Bicycles Observed during Study Period Pedestrians Observed during Study Period Pedestrians Observed during Study Period 5 Estimated bikes/day pedestrians/day 50
3743 Barnstable Rt 132 N-S @ Cape Cod Mall Entrance
Date/Time of Study Tue 4/20/10 16:00 - 17:00 Bicycles Observed during Study Period 1 Pedestrians Observed during Study Period 2 Estimated bikes/day 10 Estimated bikes/day 10 pedestrians/day 20
2716 Barnstable Rt 132 N-S @ Phinneys Ln
Date/Time of Study Fri 5/20/11 14:45 - 16:00 Bicycles Observed during Study Period 6 Pedestrians Observed during Study Period 10 Estimated bikes/day 48 Pedestrians/day Estimated bikes/day 48 Pedestrians/day
2887 Barnstable Rt 28 E-W @ Osterville - W Barnstable Rd
Date/Time of Study Tue 5/22/12 16:00 - 17:30 Bicycles Observed during Study Period Pedestrians Observed during Study Period Defends Time Study Period Bicycles Observed during Study Period Defends Time Stu
1223 Barnstable Independence Dr N-S @ Attucks Ln
Date/Time of Study Wed 5/30/12 16:00 - 17:30 Bicycles Observed during Study Period 3 Pedestrians Observed during Study Period 2 Estimated bikes/day 20 Pedestrians/day 13
2821 Barnstable Rt 28 E-W @ Yarmouth Rd
Date/Time of Study Tue 8/14/12 16:00 - 18:00 Bicycles Observed during Study Period Tue 8/14/12 16:00 - 18:00 Bicycles Observed during Study Period Tue 8/14/12 16:00 - 18:00 Bicycles Observed during Study Period Tue 8/14/12 16:00 - 18:00 Bicycles Observed during Study Period Tue 8/14/12 16:00 - 18:00 Tue 8/14/12 16:00 - 18:00 Bicycles Observed during Study Period Tue 8/14/12 16:00 - 18:00 Tue 8/14/12 16:00 - 18:00 Bicycles Observed during Study Period Tue 8/14/12 16:00 - 18:00 Tue 8/14/12 16:00 - 18:00 Bicycles Observed during Study Period Tue 8/14/12 16:00 - 18:00 Tue 8/14/12 16:00 - 18:00 Bicycles Observed during Study Period Tue 8/14/12 16:00 - 18:00 Bicycles Observed during Study Period Tue 8/14/12 16:00 - 18:00 Bicycles Observed during Study Period Tue 8/14/12 16:00 - 18:00 Bicycles Observed during Study Period Tue 8/14/12 16:00 - 18:00 Bicycles Observed during Study Period Tue 8/14/12 16:00 - 18:00 Bicycles Observed during Study Period Tue 8/14/12 16:00 - 18:00 Bicycles Observed during Study Period Tue 8/14/12 16:00 - 18:00 Bicycles Observed during Study Period Tue 8/14/12 16:00 - 18:00 Bicycles Observed during Study Period Tue 8/14/12 16:00 - 18:00 Bicycles Observed during Study Period Tue 8/14/12 16:00 - 18:00 Bicycles Observed during Study Period Tue 8/14/12 16:00 - 18:00 Bicycles Observed during Study Period Tue 8/14/12 16:00 - 18:00 Bicycles Observed during Study Period Tue 8/14/12 16:00 - 18:00 Bicycles Observed during Study Period Tue 8/14/12 16:00 - 18:00 Bicycles Observed during Study Period Tue 8/14/12 16:00 - 18:00 Bicycles Observed during Study Period Bicycles Observed during Study Period Tue 8/14/12 16:00 - 18:00 Bicycles Observed during Study Period
2897 Barnstable Rt 28 E-W @ Lumbert Mill Rd
Date/Time of Study Mon 2/25/13 16:00 - 17:00 Bicycles Observed during Study Period 1 Pedestrians Observed during Study Period 0 Estimated bikes/day 10 pedestrians/day 0
2852 Barnstable Rt 28 E-W @ Old Stage Rd
Date/Time of Study Wed 6/12/13 16:00 - 17:30 Bicycles Observed during Study Period 5 Pedestrians Observed during Study Period 6 bikes/day 5 Estimated bikes/day 5 Pedestrians/day 40
2811 Barnstable Rt 28 E-W @ Pitchers Way
Date/Time of Study Thu 6/13/13 16:00 - 17:30 Bicycles Observed during Study Period 8 Pedestrians Observed during Study Period 13 Estimated bikes/day 53 Estimated pedestrians/day 87
2836 Barnstable Rt 28 E-W @ W Main St
Date/Time of Study Thu 6/13/13 16:00 - 17:30 Bicycles Observed during Study Period 0 Pedestrians Observed during Study Period 0 Fedestrians Observed during Study Period 0 Fedestrians Observed bikes/day 0 Fedestrians Observed bikes/
3798 Barnstable Rt 28 E-W @ Phinneys Ln
Date/Time of Study Tue 6/18/13 16:00 - 17:30 Bicycles Observed during Study Period 5 Pedestrians Observed during Study Period 5 Pedestrians Observed during Study Period 5 Pedestrians Observed bikes/day 5 Pedestrians Observed bikes

Site Code Bicycle & Pedestrian Counts from Intersection Data
2829 Barnstable Rt 28 E-W @ Strawberry Hill Rd
Date/Time of Study Thu 6/20/13 16:00 - 17:30 Bicycles Observed during Study Period 3 Pedestrians Observed during Study Period 12 Estimated bikes/day 20 Estimated bikes/day 20 Pedestrians/day 80
2678 Barnstable Rt 132 N-S @ Shoot Flying Hill Rd
Date/Time of Study Thu 4/17/14 16:00 - 17:00 Bicycles Observed during Study Period 1 Pedestrians Observed during Study Period 1 Estimated bikes/day 10 pedestrians/day
2713 Barnstable Rt 132 N-S @ Attucks Ln
Date/Time of Study Thu 4/17/14 8:00 - 9:00 Bicycles Observed during Study Period 1 Pedestrians Observed during Study Period 0 Estimated bikes/day 1 pedestrians/day
2713 Barnstable Rt 132 N-S @ Attucks Ln
Date/Time of Study Thu 4/17/14 16:00 - 17:00 Bicycles Observed during Study Period 1 Pedestrians Observed during Study Period 0 Estimated bikes/day 10 pedestrians/day
2716 Barnstable Rt 132 N-S @ Phinneys Ln
Date/Time of Study Fri 4/18/14 8:00 - 9:00 Bicycles Observed during Study Period Output Pedestrians Observed during Study Period 1 Estimated bikes/day Dedestrians/day
2716 Barnstable Rt 132 N-S @ Phinneys Ln
Date/Time of Study Tue 4/22/14 16:00 - 17:00 Bicycles Observed during Study Period Pedestrians Observed during Study Period Dikes/day Estimated bikes/day Dedestrians/day
2678 Barnstable Rt 132 N-S @ Shoot Flying Hill Rd
Date/Time of Study Wed 4/23/14 8:00 - 9:00 Bicycles Observed during Study Period 1 Pedestrians Observed during Study Period 1 Estimated bikes/day 10 Pedestrians/day
Phinneys Ln N-S @ Attucks Ln
Date/Time of Study Thu 5/22/14 16:00 - 17:00 Bicycles Observed during Study Period 1 Pedestrians Observed during Study Period 1 Pedestrians Observed during Study Period 1 In the stimated bikes/day bikes/day bedestrians/day 10 Estimated bikes/day 10 Date/Time of Study Period 1 Date/Date/Date/Date/Date/Date/Date/Date/
1213 Barnstable Rt 132 N-S @ Cape Cod Community College (S End)
Date/Time of Study Wed 6/4/14 16:00 - 17:30 Bicycles Observed during Study Period 4 Pedestrians Observed during Study Period 0 Estimated bikes/day 27 pedestrians/day 0
3798 Barnstable Rt 28 E-W @ Phinneys Ln
Date/Time of Study Thu 6/19/14 07:30 - 09:00 Bicycles Observed during Study Period Pedestrians Observed during Study Period 1 Estimated bikes/day pedestrians/day 7
2836 Barnstable Rt 28 E-W @ W Main St
Date/Time of Study Wed 7/9/14 16:00 - 17:30 Bicycles Observed during Study Period Med 7/9/14 Bicycles Observed during Study Period Bicycles Observed during Study Period

Site Code Bicycle & Pedestrian Counts from Intersection Data
3867 Barnstable Rt 28 E-W @ Lincoln Rd
Date/Time of Study Wed 7/9/14 16:00 - 17:30 Bicycles Observed during Study Period 11 Pedestrians Observed during Study Period 3 Estimated bikes/day pedestrians/day Pedestrians Observed during Study Period 11 Pedestrians Observed during Study Period 13 Date/Time of Study D
2852 Barnstable Rt 28 E-W @ Old Stage Rd
Date/Time of Study Thu 7/10/14 07:30 - 09:00 Bicycles Observed during Study Period 6 Pedestrians Observed during Study Period 3 Estimated bikes/day 40 pedestrians/day 20
2829 Barnstable Rt 28 E-W @ Strawberry Hill Rd
Date/Time of Study Wed 7/16/14 07:30 - 09:00 Bicycles Observed during Study Period 0 Pedestrians Observed during Study Period 1 Estimated bikes/day 0 pedestrians/day 7
2811 Barnstable Rt 28 E-W @ Pitchers Way
Date/Time of Study Thu 7/17/14 07:30 - 09:00 Bicycles Observed during Study Period 1 Pedestrians Observed during Study Period 0 Estimated bikes/day 7 pedestrians/day
3867 Barnstable Rt 28 E-W @ Lincoln Rd
Date/Time of Study Thu 7/17/14 07:30 - 09:00 Bicycles Observed during Study Period 13 Pedestrians Observed during Study Period 8 Bicycles Observed during Study Period 53 Pedestrians Observed bikes/day 87 Estimated bikes/day pedestrians/day 53
2958 Barnstable Scudder Av N-S @ Smith St/Marston Av
Date/Time of Study Mon 9/15/14 16:00 - 17:00 Bicycles Observed during Study Period 9 Pedestrians Observed during Study Period 1 Estimated bikes/day 90 pedestrians/day 10
3872 Barnstable Rt 28 E-W @ BHS Access Rd
Date/Time of Study Thu 5/21/15 13:30 - 15:30 Bicycles Observed during Study Period 3 Pedestrians Observed during Study Period 27 Estimated bikes/day 15 pedestrians/day 135
Barnstable Main St (Hyannis) E-W @ Center St
Date/Time of Study Thu 5/28/15 14:30 - 16:00 Bicycles Observed during Study Period 10 Pedestrians Observed during Study Period 60 Estimated bikes/day 67 pedestrians/day
BHS Access Rd N-S @ Senior Center Drive / Mid School Drive
Date/Time of Study Mon 6/1/15 14:15 - 15:45 Bicycles Observed during Study Period 1 Pedestrians Observed during Study Period 21 Estimated bikes/day 7 pedestrians/day 207
2960 Barnstable Rt 28 E-W @ Newtown Rd
Date/Time of Study Wed 6/3/15 7:00 - 9:00 Bicycles Observed during Study Period 0 Pedestrians Observed during Study Period 1 Estimated bikes/day 0 pedestrians/day 5
2960 Barnstable Rt 28 E-W @ Newtown Rd
Date/Time of Study Thu 6/4/15 16:00 - 17:30 Bicycles Observed during Study Period 1 Pedestrians Observed during Study Period 0 Pedestrians/day Period 0 Pedestrians/day 1 Pedestrians Observed bikes/day 7 Pedestrians/day 1 Pedestr

Site Code Bicycle & Pedestrian Counts from Intersection Data	
2963 Barnstable Rt 28 E-W @ Rt 130	
Date/Time of Study Mon 6/22/15 07:30 - 09:00 Bicycles Observed during Study Period 1 Pedestrians Observed during Study Period 0 Estimated bikes/day 7 pedestrians/day 0	
2962 Barnstable Rt 28 E-W @ Main St (Cotuit)	
Date/Time of Study Tue 6/23/15 07:30 - 09:00 Bicycles Observed during Study Period O Pedestrians Observed during Study Period O Estimated bikes/day D pedestrians/day	
2962 Barnstable Rt 28 E-W @ Main St (Cotuit)	
Date/Time of Study Thu 6/25/15 16:00 - 17:30 Bicycles Observed during Study Period 1 Pedestrians Observed during Study Period 0 Bicycles Observed During Study Period	
2963 Barnstable Rt 28 E-W @ Rt 130	
Date/Time of Study Thu 6/25/15 16:00 - 17:30 Bicycles Observed during Study Period 2 Pedestrians Observed during Study Period 0 Bicycles Observed during Study Period 0 Bicycles Observed during Study Period 0 Dikes/day 13 Estimated bikes/day 14 pedestrians/day 0 Dicycles Observed Dikes/day 15 Dicycles Observed Dicycle	
2720 Barnstable Race Ln E-W @ Old Stage Rd/Old Falmouth Rd	
Date/Time of Study Thu 7/16/15 15:30 - 17:30 Bicycles Observed during Study Period 7 Pedestrians Observed during Study Period 5 Estimated bikes/day 35 pedestrians/day	
1247 Barnstable Main St (Hyannis) E-W @ Barnstable Rd / Ocean St	
Date/Time of Study Fri 8/14/15 16:00 - 18:00 Bicycles Observed during Study Period Bicycles Observed during Study Period 68 Pedestrians Observed during Study Period 654 Bicycles Observed bikes/day Estimated bikes/day pedestrians/day 1327	<u>'0</u>
Barnstable Main St (Hyannis) E-W @ Center St	
Date/Time of Study Fri 8/14/15 16:00 - 18:00 Bicycles Observed during Study Period Bicycles Obs	0
Barnstable Main St (Hyannis) E-W @ Lewis Bay Rd / Camp St	
Date/Time of Study Tue 6/28/16 16:00 - 17:30 Bicycles Observed during Study Period 24 Pedestrians Observed during Study Period 41 Estimated bikes/day 160 Fedestrians/day 273	3
Barnstable Main St (Hyannis) E-W @ School St	
Date/Time of Study Tue 6/28/16 16:00 - 17:30 Bicycles Observed during Study Period	7
2865 Barnstable Yarmouth Rd N-S @ Main St (Hyannis)	
Date/Time of Study Wed 7/13/16 16:00 - 17:30 Bicycles Observed during Study Period 37 Pedestrians Observed during Study Period 33 Estimated bikes/day 247 Estimated bikes/day pedestrians/day 220	0
3708 Barnstable Main St (Hyannis) E-W @ Pleasant St	
Date/Time of Study Wed 7/13/16 16:00 - 17:30 Bicycles Observed during Study Period 22 Pedestrians Observed during Study Period 90 Estimated bikes/day 147 Estimated bikes/day pedestrians/day	0

Site Code Bicycle & Pedestrian Counts from Intersection Data
Barnstable Main St (Hyannis) E-W @ Bayview St
Date/Time of Study Thu 8/18/16 16:00 - 17:30 Bicycles Observed during Study Period 18 Pedestrians Observed during Study Period 17 Estimated bikes/day 120 Estimated bikes/day 113
Barnstable Main St (Hyannis) E-W @ Center St
Date/Time of Study Tue 8/23/16 16:00 - 17:30 Bicycles Observed during Study Period 41 Pedestrians Observed during Study Period 145 Estimated bikes/day pedestrians/day 967
Barnstable Rt 132 N-S @ Festival Mall Entrance
Date/Time of Study Wed 7/26/17 16:00 - 17:30 Bicycles Observed during Study Period 10 Pedestrians Observed during Study Period 29 Estimated bikes/day 67 Fedestrians Observed during Study Period 193
Barnstable Bearses Way N-S @ Enterprise Rd
Date/Time of Study Thu 7/27/17 16:00 - 17:30 Bicycles Observed during Study Period 6 Pedestrians Observed during Study Period 9 Estimated bikes/day 40 pedestrians/day 60
Bearses Wa N-S @ Attucks Ln
Date/Time of Study Tue 8/8/17 16:00 - 17:30 Bicycles Observed during Study Period 0 Pedestrians Observed during Study Period 1 Estimated bikes/day 0 Pedestrians/day 7
3870 Barnstable Attucks Ln E-W @ Airport Rd
Date/Time of Study Thu 8/10/17 16:00 - 17:30 Bicycles Observed during Study Period O Pedestrians Observed during Study Period O Estimated bikes/day O pedestrians/day
2589 Barnstable Rt 6A E-W @ Hyannis Rd / Millway
Date/Time of Study Wed 5/30/18 16:00 - 18:00 Bicycles Observed during Study Period 29 Pedestrians Observed during Study Period 23 Estimated bikes/day 145 Estimated bikes/day 145 Estimated pedestrians/day 115
Barnstable W Main St E-W @ Pitchers Way
Date/Time of Study Thu 5/31/18 16:00 - 18:00 Bicycles Observed during Study Period 11 Pedestrians Observed during Study Period 10 Estimated bikes/day 55 Estimated pedestrians/day 50
Barnstable South St E-W @ Sea St
Date/Time of Study Tue 6/5/18 16:00 - 18:00 Bicycles Observed during Study Period 13 Pedestrians Observed during Study Period 75 Estimated bikes/day pedestrians/day 1375
3880 Barnstable Tower Hill Road N-S @ Pine Ln
Date/Time of Study Wed 6/6/18 16:00 - 18:00 Bicycles Observed during Study Period Pedestrians Observed during Study Period 8 Estimated bikes/day pedestrians/day 40
3881 Barnstable Tower Hill Rd @ South St/Oak Ln
Date/Time of Study Wed 6/6/18 16:00 - 18:00 Bicycles Observed during Study Period 3 Pedestrians Observed during Study Period 7 Estimated bikes/day 15 Pedestrians/day 35
·

Site Code Bicycle & Pedestrian Counts from	Intersection Data
Barnstable Main St (Hyannis) E-W @ Se	ea St
Date/Time of Study Tue 6/12/18 16:00 - 18:00 Bicycles Observed during Study Period 17 Pedestrians Observed during Study Period	Estimated bikes/day 85 pedestrians/day 860
3708 Barnstable Main St (Hyannis) E-W @ PI	leasant St
Date/Time of Study Thu 6/14/18 7:00 - 9:00 Bicycles Observed during Study Period 3 Pedestrians Observed during Study Period	Estimated bikes/day 15 Estimated pedestrians/day 305
Barnstable West Bay Rd E-W @ Pa	arker Rd
Date/Time of Study Wed 6/20/18 16:00 - 18:00 Bicycles Observed during Study Period 9 Pedestrians Observed during Study Period 23	Estimated bikes/day 45 pedestrians/day 115
2886 Barnstable W Main St E-W @ Pi	ine St
Date/Time of Study Wed 8/1/18 16:00 - 18:00 Bicycles Observed during Study Period 11 Pedestrians Observed during Study Period 12	Estimated bikes/day 55 Estimated pedestrians/day 60
Barnstable Main St (Hyannis) E-W @ Ba	ayview St
Date/Time of Study Wed 8/1/18 16:00 - 18:00 Bicycles Observed during Study Period 22 Pedestrians Observed during Study Period 19	Estimated bikes/day 110 Estimated pedestrians/day 95
Barnstable South St N-S @ O	cean St/Old Colony Rd
Date/Time of Study Wed 8/29/18 7:00 - 9:00 Bicycles Observed during Study Period 12 Pedestrians Observed during Study Period	Estimated bikes/day 60 Estimated pedestrians/day 965
Barnstable South St N-S @ O	cean St/Old Colony Rd
Date/Time of Study Wed 8/29/18 16:00 - 18:00 Bicycles Observed during Study Period 12 Pedestrians Observed during Study Period	Estimated bikes/day 60 Estimated pedestrians/day 2385
Barnstable Rt 28 E-W @ BI	HS Access Rd
Date/Time of Study Thu 10/25/18 6:30 - 8:30 Bicycles Observed during Study Period 5 Pedestrians Observed during Study Period	Estimated bikes/day 25 Estimated pedestrians/day 20
Barnstable Rt 28 E-W @ BI	HS Access Rd
Date/Time of Study Thu 10/25/18 13:30 - 15:30 Bicycles Observed during Study Period 6 Pedestrians Observed during Study Period 6	Estimated bikes/day 30 pedestrians/day 30
Barnstable Route 28 E-W @ Ba	arnstable Intermediate School
Date/Time of Study Tue 11/6/18 13:30 - 15:30 Bicycles Observed during Study Period 4 Pedestrians Observed during Study Period 5	Estimated bikes/day 20 Estimated pedestrians/day 40
Barnstable Rt 28 E-W @ BI	HS Access Rd
Date/Time of Study Wed 11/28/18 6:00 - 18:00 Bicycles Observed during Study Period 21 Pedestrians Observed during Study Period 30	Estimated bikes/day 18 Estimated pedestrians/day 25

Site Code Bicycle & Pedestrian Counts from Intersection Data
Barnstable Route 28 E-W @ Barnstable Intermediate School
Date/Time of Study Thu 12/13/18 6:30 - 9:00 Bicycles Observed during Study Period Output Dedestrians Observed during Study Period Output Dedes
2588 Barnstable Rt 6A E-W @ Mary Dunn Rd
Date/Time of Study Wed 5/29/19 16:00 - 18:00 Bicycles Observed during Study Period Pedestrians Observed during Study Period 3 Estimated bikes/day pedestrians/day 15
2713 Barnstable Rt 132 N-S @ Attucks Ln
Date/Time of Study Wed 5/29/19 15:30 - 17:30 Bicycles Observed during Study Period Pedestrians Observed during Study Period 3 Estimated bikes/day pedestrians/day 15
3131 Barnstable Rt 28 E-W @ Old Strawberry Hill Rd
Date/Time of Study Thu 5/30/19 13:30 - 15:30 Bicycles Observed during Study Period Pedestrians Observed during Study Period D Estimated bikes/day D pedestrians/day D D D D D D D D D D D D D D D D D D
Barnstable Rt 28 E-W @ BHS Access Rd
Date/Time of Study Thu 5/30/19 13:30 - 15:30 Bicycles Observed during Study Period 1 Pedestrians Observed during Study Period 8 Estimated bikes/day 5 Pedestrians/day 40
Barnstable Route 28 E-W @ Barnstable Intermediate School
Date/Time of Study Thu 5/30/19 13:30 - 15:30 Bicycles Observed during Study Period Pedestrians Observed during Study Period 19 Estimated bikes/day pedestrians/day 95
1268 Barnstable Rt 132 N-S @ Enterprise Rd/Independence Dr
Date/Time of Study Tue 6/11/19 15:30 - 17:30 Bicycles Observed during Study Period 21 Pedestrians Observed during Study Period 37 Estimated bikes/day 105 Pedestrians/day 185
Barnstable Rt 6 Ramp WB E-W @ Rt 132
Date/Time of Study Wed 6/19/19 16:00 - 18:00 Bicycles Observed during Study Period Pedestrians Observed during Study Period 1 Estimated bikes/day pedestrians/day 5
1226 Barnstable Rt 6 Ramp WB E-W @ Rt 132
Date/Time of Study Thu 7/11/19 7:00 - 9:00 Bicycles Observed during Study Period 1 Pedestrians Observed during Study Period 0 Estimated bikes/day 5 Estimated bikes/day 5
2713 Barnstable Rt 132 N-S @ Attucks Ln
Date/Time of Study Fri 8/9/19 7:30 - 9:30 Bicycles Observed during Study Period 5 Pedestrians Observed during Study Period 5 Pedestrians Observed during Study Period 5 Fedestrians Observed bikes/day 25 Estimated bikes/day 25 Pedestrians/day December 10
1268 Barnstable Rt 132 N-S @ Enterprise Rd/Independence Dr
Date/Time of Study Tue 8/13/19 7:30 - 9:30 Bicycles Observed during Study Period 12 Pedestrians Observed during Study Period 3 Estimated bikes/day 60 Estimated bikes/day 60 pedestrians/day 15

Site Code Bicycle & Pedestrian Counts from I	Intersection Data
Barnstable Main St (Hyannis) E-W @ Ba	arnstable Rd / Ocean St
Date/Time of Study Wed 6/17/20 16:00 - 18:00 Bicycles Observed during Study Period 77 Pedestrians Observed during Study Period	Estimated bikes/day 385 Estimated pedestrians/day 1190
2900 Barnstable Main St (Hyannis) E-W @ Hi	gh School Rd
Date/Time of Study Wed 6/17/20 16:00 - 18:00 Bicycles Observed during Study Period The production of Study Pedestrians Observed during Study Period Wed 6/17/20 16:00 - 18:00 Bicycles Observed during Study Period The production of Study Pedestrians Observed during Study Period The production of Study Pedestrians Observed during Study Period The production of Study The production of Study Pedestrians Observed during Study Period The production of Study The production of Study Pedestrians Observed during Study Period The production of Study The production of Study Pedestrians Observed during Study Period The production of Study The production	Estimated bikes/day
Barnstable Main St (Hyannis) E-W @ Se	ea St
Date/Time of Study Wed 6/17/20 16:00 - 18:00 Bicycles Observed during Study Period 19 Pedestrians Observed during Study Period	Estimated bikes/day 95 Estimated pedestrians/day 710
Barnstable South St N-S @ Oc	cean St/Old Colony Rd
Date/Time of Study Thu 6/18/20 16:00 - 18:00 Bicycles Observed during Study Period 37 Pedestrians Observed during Study Period	Estimated bikes/day 185 Estimated pedestrians/day 1025
2811 Barnstable Rt 28 E-W @ Pit	tchers Way
Date/Time of Study Mon 8/17/20 16:00 - 18:00 Bicycles Observed during Study Period 8 Pedestrians Observed during Study Period	Estimated bikes/day 40 Estimated pedestrians/day 5
2811 Barnstable Rt 28 E-W @ Pit	tchers Way
Date/Time of Study Thu 8/20/20 7:00 - 9:00 Bicycles Observed during Study Period 8 Pedestrians Observed during Study Period	Estimated bikes/day 40 Estimated pedestrians/day 5
Barnstable Rt 132 N-S @ Ca	ape Cod Mall Entrance
Date/Time of Study Tue 5/18/21 16:00 - 18:00 Bicycles Observed during Study Period Output Dedestrians Observed during Study Period 13	Estimated bikes/day 0 Estimated pedestrians/day 65
Barnstable Rt 132 N-S @ Ca	ape Cod Mall Entrance
Date/Time of Study Thu 5/20/21 7:00 - 9:00 Bicycles Observed during Study Period O Pedestrians Observed during Study Period	Estimated bikes/day 0 Estimated pedestrians/day 5
3140 Barnstable Independence Dr N-S @ Co	ommunication Wy (west)
Date/Time of Study Sat 5/22/21 11:00 - 14:00 Bicycles Observed during Study Period 1 Pedestrians Observed during Study Period 2	Estimated bikes/day 3 Estimated pedestrians/day 7
1268 Barnstable Rt 132 N-S @ En	nterprise Rd/Independence Dr
Date/Time of Study Tue 5/25/21 7:00 - 9:00 Bicycles Observed during Study Period 1 Pedestrians Observed during Study Period 6	Estimated bikes/day 5 Estimated pedestrians/day 30
1268 Barnstable Rt 132 N-S @ En	nterprise Rd/Independence Dr
Date/Time of Study Tue 5/25/21 16:00 - 18:00 Bicycles Observed during Study Period 2 Pedestrians Observed during Study Period 13	Estimated bikes/day 10 Estimated pedestrians/day 65

Site Code Bicycle & Pedestrian Counts from Intersection Data
Barnstable W Main St E-W @ Pitchers Way
Date/Time of Study Thu 5/27/21 16:00 - 18:00 Bicycles Observed during Study Period 14 Pedestrians Observed during Study Period 8 Estimated bikes/day 70 Estimated bikes/day 70 Pedestrians/day
Barnstable Independence Dr N-S @ Communication Wy (west)
Date/Time of Study Thu 5/27/21 16:00 - 18:00 Bicycles Observed during Study Period 3 Pedestrians Observed during Study Period 3 Fedestrians Observed during Study Period 5 Bicycles Observed 5 Bicycles Observed during Study Period 5 Bicycles Observed 6 Bicycles Observed 7 Bicycles Observ
Barnstable Independence Dr N-S @ Communication Wy (west)
Date/Time of Study Thu 6/3/21 7:00 - 9:00 Bicycles Observed during Study Period 8 Pedestrians Observed during Study Period 1 Estimated bikes/day 40 pedestrians/day 5
Barnstable Bearses Way E-W @ Pitchers Way
Date/Time of Study Tue 6/8/21 7:00 - 9:00 Bicycles Observed during Study Period Tue 6/8/21 7:00 - 9:00 Tue 6/8/21 7:00 - 9:0
Barnstable Bearses Way E-W @ Pitchers Way
Date/Time of Study Tue 6/8/21 16:00 - 18:00 Bicycles Observed during Study Period 8 Pedestrians Observed during Study Period 4 Estimated bikes/day pedestrians/day 20
Barnstable W Main St E-W @ Pitchers Way
Date/Time of Study Tue 6/8/21 7:00 - 9:00 Bicycles Observed during Study Period 10 Pedestrians Observed during Study Period 8 Estimated bikes/day 50 Estimated pedestrians/day
3141 Barnstable Scudder Av E-W @ Greenwood Av
Date/Time of Study Wed 6/16/21 7:00 - 9:00 Bicycles Observed during Study Period 4 Pedestrians Observed during Study Period 8 Estimated bikes/day 20 Estimated bikes/day
Barnstable Main St (Hyannis) & South St E-W @ Potter St (S) & Stevens St (N)
Date/Time of Study Thu 6/17/21 7:00 - 9:00 Bicycles Observed during Study Period Thu 6/17/21 7:00 - 9:00 Thu 6/17/21 7:00 - 9:
3138 Barnstable Craigville Beach Rd E-W @ Strawberry Hill Rd
Date/Time of Study Tue 6/29/21 16:00 - 18:00 Bicycles Observed during Study Period 8 Pedestrians Observed during Study Period 13 Estimated bikes/day 40 pedestrians/day 65
3139 Barnstable Craigville Beach Rd E-W @ South Main St
Date/Time of Study Tue 6/29/21 16:00 - 18:00 Bicycles Observed during Study Period 13 Pedestrians Observed during Study Period 20 Estimated bikes/day 55 Estimated bikes/day 55 Estimated bikes/day 55 Estimated bikes/day 56 Estimated bikes/day 55 Estimated bikes/day 56 Estimated bike
3138 Barnstable Craigville Beach Rd E-W @ Strawberry Hill Rd
Date/Time of Study Wed 6/30/21 7:00 - 9:00 Bicycles Observed during Study Period 22 Pedestrians Observed during Study Period 52 Estimated bikes/day 110 Estimated bikes/day

Site Code Bicycle & Pedestrian Counts from Intersection Data
Barnstable Main St (Hyannis) & South St E-W @ Potter St (S) & Stevens St (N)
Date/Time of Study Wed 7/28/21 16:00 - 18:00 Bicycles Observed during Study Period Pedestrians Observed during Study Period 131 Estimated bikes/day pedestrians/day 655
3141 Barnstable Scudder Av E-W @ Greenwood Av
Date/Time of Study Thu 7/29/21 16:00 - 18:00 Bicycles Observed during Study Period 12 Pedestrians Observed during Study Period 26 Bicycles Observed during Study Period 27 Bicycles Observed during Study Period 27 Bicycles Observed during Study Period 36 Bicycles Observed 36 Bicycles Observed during Study Period 36 Bicycles
3139 Barnstable Craigville Beach Rd E-W @ South Main St
Date/Time of Study Tue 8/24/21 7:00 - 9:00 Bicycles Observed during Study Period 12 Pedestrians Observed during Study Period 27 Estimated bikes/day 60 Estimated bikes/day 60 pedestrians/day 135
Bourne Rt 6&28 (Main St) E-W @ St. Margarets St
Date/Time of Study Fri 8/6/10 16:00 - 17:30 Bicycles Observed during Study Period 8 Pedestrians Observed during Study Period 33 Estimated bikes/day 53 Figure 15:00 - 17:30 Bicycles Observed during Study Period 53 Bicycles Observed during Study Period 54 Bicycles Observed 64 Bicycles Observed 75 Bic
Bourne Memorial Circle E-W @ Main St / Rt 6 Bypass / Lincoln Av
Date/Time of Study Tue 8/10/10 16:00 - 17:00 Bicycles Observed during Study Period Pedestrians Observed during Study Period Pedestrians Observed bikes/day Discreption Estimated bikes/day Discreption Discre
Bourne Sandwich Rd E-W @ Adams St
Date/Time of Study Thu 5/24/12 16:00 - 17:30 Bicycles Observed during Study Period 1 Pedestrians Observed during Study Period 9 Estimated bikes/day 7 Fedestrians/day 60
Bourne Cranberry Hwy (former Rt 6A) E-W @ Rt 6A Sandwich Rd
Date/Time of Study Thu 5/24/12 16:00 - 17:30 Bicycles Observed during Study Period 2 Pedestrians Observed during Study Period 0 Bicycles Observed during Study Period 0 Bicycles Observed during Study Period 0 Dikes/day 13 Estimated bikes/day 0
1002 Bourne Rt 6 Scenic E-W @ Bourne Scenic Park/ Nightingale Pond
Date/Time of Study Thu 6/28/12 16:00 - 18:00 Bicycles Observed during Study Period 12 Pedestrians Observed during Study Period 16 Bicycles Observed during Study Period 17 Bicycles Observed during Study Period 16 Bicycles Observed during Study Period 16 Bicycles Observed during Study Period 17 Bicycles Observed during Study Period 18 Bicycles Observed 19 Bicycles
Bourne Rt 28 N-S @ Jonathan Bourne Dr
Date/Time of Study Mon 3/24/14 8:00 - 9:00 Bicycles Observed during Study Period O Pedestrians Observed during Study Period O Estimated bikes/day O pedestrians/day O
Rt 28 N-S @ Jonathan Bourne Dr
Date/Time of Study Mon 3/24/14 16:00 - 17:00 Bicycles Observed during Study Period O Pedestrians Observed during Study Period O Estimated bikes/day O Pedestrians/day O D D D D D D D D D D D D
3859 Bourne Rt 28 N-S @ Portside Dr
Date/Time of Study Mon 3/24/14 8:00 - 9:00 Bicycles Observed during Study Period O Pedestrians Observed during Study Period O Estimated bikes/day O pedestrians/day O

Site Code Bicycle & Pedestrian Counts from Intersection Data
Bourne Sandwich Rd E-W @ Ben Abbey Rd
Date/Time of Study Tue 5/27/14 16:00 - 17:30 Bicycles Observed during Study Period O Pedestrians Observed during Study Period O Estimated bikes/day O Pedestrians/day O D D D D D D D D D D D D
1006 Bourne Cranberry Highway E-W @ Ben Abbey Rd
Date/Time of Study Tue 5/27/14 16:00 - 17:30 Bicycles Observed during Study Period O Pedestrians Observed during Study Period 1 Estimated bikes/day O Pedestrians/day 7
Bourne Cranberry Hwy (former Rt 6A) E-W @ Adams St
Date/Time of Study Tue 5/27/14 16:00 - 17:30 Bicycles Observed during Study Period 1 Pedestrians Observed during Study Period 1 Estimated bikes/day 7 pedestrians/day 7
Bourne Sandwich Rd E-W @ Ben Abbey Rd
Date/Time of Study Thu 5/29/14 07:30 - 09:00 Bicycles Observed during Study Period 0 Pedestrians Observed during Study Period 0 Pedestrians Observed during Study Period 0 Estimated bikes/day 0 Pedestrians/day 0
1006 Bourne Cranberry Highway E-W @ Ben Abbey Rd
Date/Time of Study Thu 5/29/14 07:30 - 09:00 Bicycles Observed during Study Period 0 Pedestrians Observed during Study Period 0 Dedestrians Observed during Study Period 0 Dedestrians Observed bikes/day 0 Estimated pedestrians/day 0
Bourne Sandwich Rd E-W @ Adams St
Date/Time of Study Thu 5/29/14 16:00 - 17:30 Bicycles Observed during Study Period 1 Pedestrians Observed during Study Period 0 Estimated bikes/day 7 pedestrians/day 0
2396 Bourne Sandwich Rd E-W @ Adams St
Date/Time of Study Wed 6/4/14 07:30 - 09:00 Bicycles Observed during Study Period 0 Pedestrians Observed during Study Period 0 Dedestrians Observed during Study Period 0 Estimated bikes/day 0 pedestrians/day 0
Bourne Cranberry Hwy (former Rt 6A) E-W @ Adams St
Date/Time of Study Wed 6/4/14 07:30 - 09:00 Bicycles Observed during Study Period 0 Pedestrians Observed during Study Period 0 Dedestrians Observed bikes/day 0 Estimated bikes/day 0 pedestrians/day 0
Bourne Rt 6&28 (Main St) E-W @ St. Margarets St
Date/Time of Study Thu 8/7/14 7:00 - 9:00 Bicycles Observed during Study Period 4 Pedestrians Observed during Study Period 18 Estimated bikes/day 20 Estimated bikes/day 20 pedestrians/day
Bourne Rt 6&28 (Main St) E-W @ St. Margarets St
Date/Time of Study Thu 8/7/14 16:00 - 17:30 Bicycles Observed during Study Period 6 Pedestrians Observed during Study Period 16 Bicycles Observed during Study Period 17:30 Bicycles Observed during Study Period 16 Bicycles Observed during Study Period 16 Bicycles Observed during Study Period 16 Bicycles Observed during Study Period 17:30 Bicycles Observed during Study Period 16 Bicycles Observed during Study Period 17 Bicycles Observed during Study Period 16 Bicycles Observed During Study Period 17 Bicycles Observed During Study Period 16 Bicycles Observed During S
Rt 6&28 E-W @ Academy Dr
Date/Time of Study Tue 12/9/14 7:00 - 9:00 Bicycles Observed during Study Period O Pedestrians Observed during Study Period 19 Estimated bikes/day O Pedestrians/day 95

3
5
0
5
0
<u>; </u>
5
nne
5 0 0

Site Code Bicycle 8	k Pedestrian Counts from Intersection Data
3794 Chatham Date/Time of Study Tue 6/1/10 16:00 - 17:00	Old Queen Anne Rd E-W @ George Ryder Rd Bicycles Observed during Study Period
2602 Chatham Date/Time of Study Tue 6/8/10 15:30 - 18:00	Rt 28 (N) & Shore Rd N-S @ Rt 28 (S) & Old Harbor Rd Bicycles Observed during Study Period
3815 Chatham Date/Time of Study Tue 6/8/10 15:30 - 18:00	Rt 28 N-S @ Post Office Rd Bicycles Observed during Study Period
Date/Time of Study Thu 6/10/10 7:00 - 9:00	Rt 28 (N) & Shore Rd N-S @ Rt 28 (S) & Old Harbor Rd Bicycles Observed during Study Period 2 Estimated bikes/day
3815 Chatham Date/Time of Study Thu 6/10/10 7:00 - 9:00	Rt 28 N-S @ Post Office Rd Bicycles Observed during Study Period 1 Pedestrians Observed during Study Period 8 Estimated bikes/day 5 Pedestrians/day 40
2590 Chatham Date/Time of Study Tue 6/15/10 15:00 - 18:00	Old Queen Anne Rd E-W @ Training Field Rd Bicycles Observed during Study Period 3 Estimated bikes/day 10 Estimated pedestrians/day 10 Estimated bikes/day 10 Estimated pedestrians/day 10 Estimated bikes/day 10
3703 Chatham Date/Time of Study Tue 6/15/10 15:00 - 18:00	Rt 28 E-W @ Barn Hill Rd Bicycles Observed during Study Period 8 Estimated bikes/day 127 Estimated pedestrians/day 27
2590 Chatham Date/Time of Study Thu 6/17/10 7:00 - 9:00	Old Queen Anne Rd E-W @ Training Field Rd Bicycles Observed during Study Period
3703 Chatham Date/Time of Study Thu 6/17/10 7:00 - 9:00	Rt 28 E-W @ Barn Hill Rd Bicycles Observed during Study Period 10 Estimated bikes/day 65 pedestrians/day 50
Date/Time of Study Tue 6/22/10 15:00 - 18:00	Rt 28 NONTYPICAL E-W @ Queen Ann Rd/Crowell Rd Bicycles Observed during Study Period Estimated bikes/day
2637 Chatham Date/Time of Study Thu 6/24/10 7:00 - 9:00	Rt 28 NONTYPICAL E-W @ Queen Ann Rd/Crowell Rd Bicycles Observed during Study Period

Site Code Bicycle & Pedestrian Counts from Intersection Data
1016 Chatham Rt 28 E-W @ Seaquanset Rd
Date/Time of Study Tue 6/7/11 15:15 - 18:00 Bicycles Observed during Study Period 17 Pedestrians Observed during Study Period 12 Estimated bikes/day 62 Fedestrians/day 44
Rt 28 E-W @ George Ryder Rd
Date/Time of Study Tue 6/7/11 15:00 - 18:00 Bicycles Observed during Study Period 17 Pedestrians Observed during Study Period 11 Estimated bikes/day 57 pedestrians/day 57 pedestrians/day
1016 Chatham Rt 28 E-W @ Seaquanset Rd
Date/Time of Study Thu 6/9/11 7:00 - 9:00 Bicycles Observed during Study Period Thu 6/9/11 7:00 - 9:00 Bicycles Observed during Study Period Thu 6/9/11 7:00 - 9:00 Bicycles Observed during Study Period Thu 6/9/11 7:00 - 9:00 Bicycles Observed during Study Period Thu 6/9/11 7:00 - 9:00 Bicycles Observed during Study Period Thu 6/9/11 7:00 - 9:00 Bicycles Observed during Study Period Thu 6/9/11 7:00 - 9:00 Bicycles Observed during Study Period Thu 6/9/11 7:00 - 9:00 Bicycles Observed during Study Period Thu 6/9/11 7:00 - 9:00 Bicycles Observed during Study Period Thu 6/9/11 7:00 - 9:00 Bicycles Observed during Study Period Thu 6/9/11 7:00 - 9:00 Bicycles Observed during Study Period Thu 6/9/11 7:00 - 9:00 Bicycles Observed during Study Period Thu 6/9/11 7:00 - 9:00 Bicycles Observed during Study Period Thu 6/9/11 7:00 - 9:00 Bicycles Observed during Study Period
Rt 28 E-W @ George Ryder Rd
Date/Time of Study Thu 6/9/11 7:00 - 9:00 Bicycles Observed during Study Period 8 Pedestrians Observed during Study Period 8 Fedestrians Observed during Study Period 8 Fedestrians Observed bikes/day 40 Fedestrians/day 40 Fedestrians/day
Chatham Rt 28 E-W @ Stony Hill Rd
Date/Time of Study Tue 7/19/11 15:00 - 18:00 Bicycles Observed during Study Period Tue 7/19/11 15:00 - 18:00 Bicycles Observed during Study Period Tue 7/19/11 15:00 - 18:00 Bicycles Observed during Study Period Tue 7/19/11 15:00 - 18:00 Bicycles Observed during Study Period Tue 7/19/11 15:00 - 18:00 Bicycles Observed during Study Period Tue 7/19/11 15:00 - 18:00 Bicycles Observed during Study Period Tue 7/19/11 15:00 - 18:00 Bicycles Observed during Study Period Tue 7/19/11 15:00 - 18:00 Bicycles Observed during Study Period Tue 7/19/11 15:00 - 18:00 Bicycles Observed during Study Period Tue 7/19/11 15:00 - 18:00 Bicycles Observed during Study Period Tue 7/19/11 15:00 - 18:00 Bicycles Observed during Study Period Tue 7/19/11 15:00 - 18:00 Bicycles Observed during Study Period Tue 7/19/11 15:00 - 18:00 Bicycles Observed during Study Period Tue 7/19/11 15:00 - 18:00 Bicycles Observed during Study Period Tue 7/19/11 15:00 - 18:00 Bicycles Observed during Study Period Tue 7/19/11 15:00 - 18:00 Bicycles Observed during Study Period Tue 7/19/11 15:00 - 18:00 Bicycles Observed during Study Period Tue 7/19/11 15:00 - 18:00 Bicycles Observed during Study Period Tue 7/19/11 15:00 - 18:00 Bicycles Observed during Study Period Tue 7/19/11 15:00 - 18:00 Bicycles Observed during Study Period Bicyc
Chatham Rt 28 E-W @ Stony Hill Rd
Date/Time of Study Thu 7/21/11 7:00 - 9:00 Bicycles Observed during Study Period 18 Pedestrians Observed during Study Period 17 Estimated bikes/day 90 Fedestrians/day 85
Chatham Old Queen Anne Rd E-W @ Stepping Stone
Date/Time of Study Fri 8/30/19 9:00 - 11:00 Bicycles Observed during Study Period 119 Pedestrians Observed during Study Period 595 Estimated bikes/day 595 Pedestrians/day
Dennis Upper County Rd E-W @ Searsville Rd
Date/Time of Study Mon 6/8/09 7:00 - 9:00 Bicycles Observed during Study Period 1 Pedestrians Observed during Study Period 0 Estimated bikes/day 5 Pedestrians/day
3771 Dennis Upper County Rd N-S @ Great Western Rd
Date/Time of Study Mon 6/8/09 7:00 - 9:00 Bicycles Observed during Study Period 3 Pedestrians Observed during Study Period 1 Estimated bikes/day 15 Estimated bikes/day 5
2766 Dennis Rt 28 E-W @ Rt 134/Swan River Rd
Date/Time of Study Tue 7/21/09 16:00 - 18:00 Bicycles Observed during Study Period 28 Pedestrians Observed during Study Period 10 Estimated bikes/day 140 Estimated bikes/day pedestrians/day 50
2660 Dennis Rt 134 N-S @ Upper County Rd/ Highbank Rd
Date/Time of Study Tue 7/28/09 16:00 - 18:00 Bicycles Observed during Study Period 26 Pedestrians Observed during Study Period 17 Estimated bikes/day 130 Estimated bikes/day pedestrians/day Pedestrians/day Pedestrians/day 130

Site Code Bicycle & Pedestrian Counts from Intersection Data
2660 Dennis Rt 134 N-S @ Upper County Rd/ Highbank Rd
Date/Time of Study Thu 7/30/09 7:00 - 9:00 Bicycles Observed during Study Period 11 Pedestrians Observed during Study Period 6 Estimated bikes/day 55 Pedestrians/day
Upper County Rd N-S @ Great Western Rd
Date/Time of Study Wed 8/5/09 16:00 - 18:00 Bicycles Observed during Study Period 20 Pedestrians Observed during Study Period 5 Estimated bikes/day pedestrians/day 25
2766 Dennis Rt 28 E-W @ Rt 134/Swan River Rd
Thu 8/6/09 7:00 - 9:00 Bicycles Observed during Study Period 8 Pedestrians Observed during Study Period 11 Estimated bikes/day 40 Estimated pedestrians/day 55
3805 Dennis Rt 134 N-S @ Center St
Date/Time of Study Tue 8/11/09 16:00 - 18:00 Bicycles Observed during Study Period Pedestrians Observed during Study Period 4 Estimated bikes/day pedestrians/day 20
Dennis Upper County Rd E-W @ Searsville Rd
Date/Time of Study Thu 8/13/09 16:00 - 18:00 Bicycles Observed during Study Period 10 Pedestrians Observed during Study Period 0 Estimated bikes/day 50 Pedestrians/day
3805 Dennis Rt 134 N-S @ Center St
Thu 8/13/09 7:00 - 9:00 Bicycles Observed during Study Period 6 Pedestrians Observed during Study Period 1 Estimated bikes/day 30 Estimated pedestrians/day 5
1017 Dennis Route 134 N-S @ Old Chatham Rd (n)
Date/Time of Study Tue 6/28/11 16:00 - 18:00 Bicycles Observed during Study Period Pedestrians Observed during Study Period 10 Estimated bikes/day pedestrians/day 50
1045 Dennis Route 134 N-S @ Old Chatham Rd (s)
Date/Time of Study Tue 6/28/11 16:00 - 18:00 Bicycles Observed during Study Period Pedestrians Observed during Study Period Tue 6/28/11 16:00 - 18:00 Bicycles Observed during Study Period Tue 6/28/11 16:00 - 18:00 Bicycles Observed during Study Period Tue 6/28/11 16:00 - 18:00 Bicycles Observed during Study Period Tue 6/28/11 16:00 - 18:00 Bicycles Observed during Study Period Tue 6/28/11 16:00 - 18:00
1017 Dennis Route 134 N-S @ Old Chatham Rd (n)
Date/Time of Study Thu 6/30/11 7:00 - 9:00 Bicycles Observed during Study Period 4 Pedestrians Observed during Study Period 7 Estimated bikes/day 20 Estimated pedestrians/day 35
1045 Dennis Route 134 N-S @ Old Chatham Rd (s)
Date/Time of Study Thu 6/30/11 7:00 - 9:00 Bicycles Observed during Study Period 6 Dedestrians Observed during Study Period 5 Fedestrians Observed during Study Period 5 Estimated bikes/day 30 Estimated pedestrians/day pedestrians/day
2549 Dennis Airline Rd N-S @ Old Chatham Rd
Date/Time of Study Thu 7/7/11 7:00 - 9:00 Bicycles Observed during Study Period 3 Pedestrians Observed during Study Period 3 Estimated bikes/day 15 Estimated bikes/day 15

Site Code Bicycle & Pedestrian Counts from Intersection I	<u>Data</u>
2549 Dennis Airline Rd N-S @ Old Chatham Rd	
1 210/0100 000011011	stimated ians/day 10
1018 Dennis Rt 134 N-S @ Setucket Rd	
Bioyeles observed A redestrictis observed E ================================	stimated ians/day 25
1018 Dennis Rt 134 N-S @ Setucket Rd	
bioyeles observed 16 i edesarians observed 0	stimated ians/day 40
2555 Dennis Rt 134 N-S @ Airline Rd	
1 210/210 21001111 1 1 1 1 1 1 1 1 1 1 1 1 1 1	stimated ians/day 35
2571 Dennis Rt 134 N-S @ Bob Crowell Rd (old Acc	ess Rd)
bicycles observed 11) I redestriant observed 1	stimated ians/day 25
Dennis Rt 134 N-S @ Airline Rd	
1 2.0/c.05 0.550.150 1/1 1.50050.150 0 1 1/2	stimated ians/day 40
2571 Dennis Rt 134 N-S @ Bob Crowell Rd (old Acc	ess Rd)
-:-/:::: U :::::::::::: K MN	stimated ians/day 30
3866 Dennis Rt 6A E-W @ Nobscussett Rd	
1 2:0/6:05 0550:154 1/// 1 04050:164 1///	stimated ians/day 450
3866 Dennis Rt 6A E-W @ Nobscussett Rd	
1 2:0/6:05 0550:104 100 1 04050:104 100 1 1111	stimated ians/day 240
3866 Dennis Rt 6A E-W @ Nobscussett Rd	
1/	stimated ians/day 1075
1280 Dennis Rt 28 E-W @ Division Street	
	stimated ians/day

Site Code Bicycle & Pedestrian Counts from Intersection Data
1280 Dennis Rt 28 E-W @ Division Street
Date/Time of Study Thu 7/13/17 7:00 - 9:00 Bicycles Observed during Study Period 11 Pedestrians Observed during Study Period 13 Estimated bikes/day 55 pedestrians/day
2752 Dennis Rt 28 E-W @ Upper County Rd (N) & sitedrive (S)
Date/Time of Study Tue 7/18/17 16:00 - 18:00 Bicycles Observed during Study Period 13 Pedestrians Observed during Study Period 7 Estimated bikes/day 65 pedestrians/day
2752 Dennis Rt 28 E-W @ Upper County Rd (N) & sitedrive (S)
Date/Time of Study Tue 7/25/17 7:00 - 9:00 Bicycles Observed during Study Period Tue 7/25/17 7:00 - 9:00 Tue 7/25/17 7:00 - 9:00 Bicycles Observed during Study Period Tue 7/25/17 7:00 - 9:00 Tue 7/25/17 7:00 - 9:00 Bicycles Observed during Study Period Tue 7/25/17 7:00 - 9:00 Tue 7/25/
2782 Dennis Rt 28 E-W @ School St
Date/Time of Study Thu 8/10/17 7:00 - 9:00 Bicycles Observed during Study Period 18 Pedestrians Observed during Study Period 11 Estimated bikes/day 90 Estimated bikes/day pedestrians/day 55
2782 Dennis Rt 28 E-W @ School St
Date/Time of Study Wed 8/23/17 16:00 - 18:00 Bicycles Observed during Study Period T Pedestrians Observed during Study Period 12 Estimated bikes/day Bicycles Observed during Study Period 60
2555 Dennis Rt 134 N-S @ Airline Rd
Date/Time of Study Wed 9/19/18 16:00 - 18:00 Bicycles Observed during Study Period 1 Pedestrians Observed during Study Period 6 Estimated bikes/day pedestrians/day 5 pedestrians/day
2617 Dennis Rt 134 N-S @ Theophilus F. Smith Rd
Date/Time of Study Tue 10/2/18 16:00 - 18:00 Bicycles Observed during Study Period Pedestrians Observed during Study Period 1 Estimated bikes/day pedestrians/day 5
2571 Dennis Rt 134 N-S @ Bob Crowell Rd (old Access Rd)
Date/Time of Study Tue 10/9/18 16:00 - 18:00 Bicycles Observed during Study Period Bicycles Observed during Study Period Tue 10/9/18 16:00 - 18:00 Bicycles Observed during Study Period Bicycles Observed during Study Period Tue 10/9/18 16:00 - 18:00 Bicycles Observed during Study Period Tue 10/9/18 16:00 - 18:00 Bicycles Observed during Study Period Tue 10/9/18 16:00 - 18:00 Bicycles Observed during Study Period Tue 10/9/18 16:00 - 18:00 Bicycles Observed during Study Period Tue 10/9/18 16:00 - 18:00 Bicycles Observed during Study Period Tue 10/9/18 16:00 - 18:00 Bicycles Observed during Study Period Tue 10/9/18 16:00 - 18:00
2555 Dennis Rt 134 N-S @ Airline Rd
Date/Time of Study Mon 7/15/19 16:00 - 18:00 Bicycles Observed during Study Period 5 Pedestrians Observed during Study Period 4 Estimated bikes/day pedestrians/day 20
2571 Dennis Rt 134 N-S @ Bob Crowell Rd (old Access Rd)
Date/Time of Study Mon 7/15/19 16:00 - 18:00 Bicycles Observed during Study Period 14 Pedestrians Observed during Study Period 0 Estimated bikes/day 70 Estimated bikes/day pedestrians/day pedestrians/day
1208 Dennis Rt 134 N-S @ Patriots Square/ Market Pl
Date/Time of Study Tue 7/16/19 16:00 - 18:00 Bicycles Observed during Study Period

Site Code Bicycle & Pedestrian Counts from Intersection Data
2555 Dennis Rt 134 N-S @ Airline Rd
Date/Time of Study Tue 7/16/19 7:00 - 9:00 Bicycles Observed during Study Period 7 Pedestrians Observed during Study Period 0 Estimated bikes/day 35 Estimated bikes/day 0
2571 Dennis Rt 134 N-S @ Bob Crowell Rd (old Access Rd)
Date/Time of Study Tue 7/16/19 7:00 - 9:00 Bicycles Observed during Study Period 5 Pedestrians Observed during Study Period 1 Estimated bikes/day 25 pedestrians/day 5
Dennis Rt 134 N-S @ Theophilus F. Smith Rd
Date/Time of Study Tue 7/16/19 16:00 - 18:00 Bicycles Observed during Study Period 14 Pedestrians Observed during Study Period 5 Estimated bikes/day 70 pedestrians/day 25
3126 Dennis Main St N-S @ Market Pl
Date/Time of Study Tue 7/16/19 11:00 - 13:00 Bicycles Observed during Study Period 5 Pedestrians Observed during Study Period 1 Estimated bikes/day 25 pedestrians/day 5
3126 Dennis Main St N-S @ Market Pl
Date/Time of Study Tue 7/16/19 16:00 - 18:00 Bicycles Observed during Study Period 5 Pedestrians Observed during Study Period 4 Estimated bikes/day 25 pedestrians/day 20
1208 Dennis Rt 134 N-S @ Patriots Square/ Market Pl
Date/Time of Study Wed 7/17/19 7:00 - 9:00 Bicycles Observed during Study Period 9 Pedestrians Observed during Study Period 1 Estimated bikes/day 45 Estimated bikes/day 5
1208 Dennis Rt 134 N-S @ Patriots Square/ Market Pl
Date/Time of Study Wed 7/17/19 11:00 - 13:00 Bicycles Observed during Study Period 12 Pedestrians Observed during Study Period 5 Estimated bikes/day 60 pedestrians/day 25
Dennis Rt 134 N-S @ Theophilus F. Smith Rd
Date/Time of Study Wed 7/17/19 7:00 - 9:00 Bicycles Observed during Study Period 10 Pedestrians Observed during Study Period 3 Estimated bikes/day 50 pedestrians/day 15
2617 Dennis Rt 134 N-S @ Theophilus F. Smith Rd
Date/Time of Study Wed 7/17/19 11:00 - 13:00 Bicycles Observed during Study Period 19 Pedestrians Observed during Study Period 3 Estimated bikes/day 95 Estimated bikes/day 95 pedestrians/day 15
3126 Dennis Main St N-S @ Market Pl
Date/Time of Study Wed 7/17/19 7:00 - 9:00 Bicycles Observed during Study Period 5 Pedestrians Observed during Study Period 0 Estimated bikes/day 25 Estimated pedestrians/day 0
1208 Dennis Rt 134 N-S @ Patriots Square/ Market Pl
Date/Time of Study Tue 7/7/20 11:00 - 13:00 Bicycles Observed during Study Period 7 Pedestrians Observed during Study Period 6 Estimated bikes/day 35 Estimated pedestrians/day 30

Site Code Bicycle & Pedestrian Counts from Intersection Data
2508 Dennis Rt 134 N-S @ Setucket Rd
Date/Time of Study Wed 7/29/20 7:00 - 8:45 Bicycles Observed during Study Period 13 Pedestrians Observed during Study Period 0 Estimated bikes/day 74 Pedestrians/day 0
2508 Dennis Rt 134 N-S @ Setucket Rd
Date/Time of Study Wed 7/29/20 16:00 - 18:00 Bicycles Observed during Study Period Pedestrians Observed during Study Period T Estimated bikes/day Fedestrians/day Bicycles Observed during Study Period T Date/Time of Study Bicycles Observed during Study Period T Date/Time of Study Bicycles Observed during Study Period T Date/Time of Study Bicycles Observed during Study Period T Date/Time of Study Bicycles Observed during Study Period T Date/Time of Study Bicycles Observed during Study Period Date/Time of Study P
2808 Dennis Lower County Rd E-W @ Sea St
Date/Time of Study Wed 8/18/21 16:00 - 18:00 Bicycles Observed during Study Period 13 Pedestrians Observed during Study Period 25 Estimated bikes/day 65 Estimated bikes/day 65 pedestrians/day 125
2844 Dennis Lower County Rd E-W @ Old Wharf Rd
Date/Time of Study Wed 8/18/21 16:00 - 18:00 Bicycles Observed during Study Period Pedestrians Observed during Study Period 19 Estimated bikes/day 110 Estimated bikes/day pedestrians/day 95
2306 Eastham Rt 6 N-S @ Brackett Rd
Date/Time of Study Tue 2/3/09 7:00 - 9:00 Bicycles Observed during Study Period Output Pedestrians Observed during Study Period 3 Estimated bikes/day pedestrians/day 15
Brackett Rd E-W @ Holmes Rd
Date/Time of Study Thu 2/5/09 16:00 - 17:30 Bicycles Observed during Study Period 2 Pedestrians Observed during Study Period 1 Estimated bikes/day 13 Estimated pedestrians/day 7
2306 Eastham Rt 6 N-S @ Brackett Rd
Date/Time of Study Tue 2/10/09 7:00 - 9:00 Bicycles Observed during Study Period Output Dedestrians Observed during Study Period Tue 2/10/09 7:00 - 9:00 Dedestrians Observed during Study Period Tue 2/10/09 7:00 - 9:00 Dedestrians Observed during Study Period
2305 Eastham Nauset Rd N-S @ Brackett Rd
Date/Time of Study Wed 2/11/09 16:00 - 17:30 Bicycles Observed during Study Period Pedestrians Observed during Study Period 2 Estimated bikes/day 0 Pedestrians/day 13
Brackett Rd E-W @ Holmes Rd
Date/Time of Study Wed 2/18/09 7:00 - 9:00 Bicycles Observed during Study Period Pedestrians Observed during Study Period 3 Estimated bikes/day pedestrians/day 15
2306 Eastham Rt 6 N-S @ Brackett Rd
Date/Time of Study Thu 2/19/09 16:00 - 17:30 Bicycles Observed during Study Period 4 Pedestrians Observed during Study Period 5 Estimated bikes/day 27 Estimated bikes/day 27 Pedestrians/day 20
2305 Eastham Nauset Rd N-S @ Brackett Rd
Date/Time of Study Wed 2/25/09 7:00 - 9:00 Bicycles Observed during Study Period 1 Pedestrians Observed during Study Period 1 Estimated bikes/day 5 Estimated pedestrians/day 5 5

Site Code Bicycle & Ped	estrian Counts from Intersection Data
2321 Eastham	Bridge Rd N-S @ Herring Brook Rd
Date/Time of Study Tue 7/6/10 16:00 - 17:30 Bicycles Ob during Study	
3726 Eastham	Massasoit Rd N-S @ Old County Rd
Date/Time of Study Tue 7/6/10 16:00 - 17:30 Bicycles Ob during Study	
3823 Eastham	Kingsbury Beach Rd E-W @ Great Pond Rd
Date/Time of Study Tue 7/6/10 16:00 - 17:30 Bicycles Ob during Study	
1255 Eastham	Rt 6 N-S @ Governor Prence (N End)
Date/Time of Study Wed 8/25/10 16:00 - 17:30 Bicycles Ob during Study	
2301 Eastham	Rt 6 N-S @ Nauset Rd (N end) & Wampum Ln
Date/Time of Study Mon 8/8/11 16:15 - 17:30 Bicycles Ob during Study	
1263 Eastham	Rt 6 N-S @ Aspinet Rd
Date/Time of Study Tue 8/9/11 16:00 - 17:30 Bicycles Ob during Study	
2304 Eastham	Massasoit Rd N-S @ Herring Brook Rd
Date/Time of Study Wed 8/17/11 16:00 - 18:00 Bicycles Ob during Study	
1263 Eastham	Rt 6 N-S @ Aspinet Rd
Date/Time of Study Tue 7/7/15 16:00 - 17:30 Bicycles Ob during Study	
1273 Eastham	Rt 6 N-S @ Oak Rd
Date/Time of Study Tue 7/21/15 16:00 - 17:30 Bicycles Ob during Study	
2301 Eastham	Rt 6 N-S @ Nauset Rd (N end) & Wampum Ln
Date/Time of Study Wed 8/5/15 7:00 - 9:00 Bicycles Ob during Study	
2301 Eastham	Rt 6 N-S @ Nauset Rd (N end) & Wampum Ln
Date/Time of Study Wed 8/12/15 16:00 - 17:30 Bicycles Ob during Study	

Site Code Bicycle & Pedestrian Counts from Intersection Data	
2306 Eastham Rt 6 N-S @ Brackett Rd	
Date/Time of Study Wed 8/12/15 16:00 - 17:30 Bicycles Observed during Study Period 17 Pedestrians Observed during Study Period 9 Estimated bikes/day 113 Estimated bikes/day 113 Estimated pedestrians/day	50
2306 Eastham Rt 6 N-S @ Brackett Rd	
Date/Time of Study Thu 8/13/15 7:30 - 9:00 Bicycles Observed during Study Period 18 Pedestrians Observed during Study Period 11 Estimated bikes/day 120 Estimated bikes/day 120 Pedestrians/day	73
1273 Eastham Rt 6 N-S @ Oak Rd	
Date/Time of Study Mon 8/17/15 07:30 - 09:00 Bicycles Observed during Study Period 2 Pedestrians Observed during Study Period 0 Estimated bikes/day 13 Estimated bikes/day 13	0
1263 Eastham Rt 6 N-S @ Aspinet Rd	
Date/Time of Study Tue 8/18/15 7:30 - 9:00 Bicycles Observed during Study Period 8 Pedestrians Observed during Study Period 0 Estimated bikes/day Fedestrians/day Fedestrians Observed during Study Period 10 Fedestrians Observed bikes/day Fedestrians Observed during Study Period 10 Fedestrians Observed bikes/day 10 Fedestrians Observed bikes/day 10 Fedestrians Observed bikes/day 10 Fedestrians Observed bikes/day 10 Fedestrians Observed during Study Period 10 Fedestrians Observed bikes/day 10 Fedestrians Obs	0
1255 Eastham Rt 6 N-S @ Governor Prence (N End)	
Date/Time of Study Tue 8/16/16 14:00 - 15:00 Bicycles Observed during Study Period 4 Pedestrians Observed during Study Period 0 Estimated bikes/day 40 pedestrians/day	0
1255 Eastham Rt 6 N-S @ Governor Prence (N End)	
Date/Time of Study Thu 8/18/16 8:00 - 10:00 Bicycles Observed during Study Period 8 Pedestrians Observed during Study Period 0 Estimated bikes/day 40 Fedestrians/day	0
2301 Eastham Rt 6 N-S @ Nauset Rd (N end) & Wampum Lr	ı
Date/Time of Study Wed 7/11/18 11:00 - 13:00 Bicycles Observed during Study Period 50 Pedestrians Observed during Study Period 6 Estimated bikes/day 250 Estimated pedestrians/day 3	80
2301 Eastham Rt 6 N-S @ Nauset Rd (N end) & Wampum Lr	1
Date/Time of Study Wed 7/11/18 16:00 - 18:00 Bicycles Observed during Study Period 28 Pedestrians Observed during Study Period 2 Estimated bikes/day 140 Estimated bikes/day pedestrians/day	10
2306 Eastham Rt 6 N-S @ Brackett Rd	
Date/Time of Study Wed 7/11/18 11:00 - 13:00 Bicycles Observed during Study Period 53 Pedestrians Observed during Study Period 51 Pedestrians Observed during Study Period 53 Pedestrians Observed during Study Period 54 Pedestrians Observed 5	75
2306 Eastham Rt 6 N-S @ Brackett Rd	
Date/Time of Study Wed 7/11/18 16:00 - 18:00 Bicycles Observed during Study Period 28 Pedestrians Observed during Study Period 5 Estimated bikes/day 140 Pedestrians/day 2	25
2310 Eastham Rt 6 N-S @ Massasoit Rd	
Date/Time of Study Mon 8/19/19 11:00 - 13:00 Bicycles Observed during Study Period 2 Pedestrians Observed during Study Period 5 Estimated bikes/day pedestrians/day 2	25

Site Code Bicycle & Pedestrian Counts from Intersection Data
2310 Eastham Rt 6 N-S @ Massasoit Rd
Date/Time of Study Mon 8/19/19 16:00 - 18:00 Bicycles Observed during Study Period
Rt 28 E-W @ Jones Rd (east end) / Worcester Ct
Date/Time of Study Mon 6/15/09 16:00 - 17:30 Bicycles Observed during Study Period 8 Pedestrians Observed during Study Period 26 Estimated bikes/day 53 Estimated bikes/day 53 pedestrians/day
Rt 28 E-W @ Davisville Rd
Date/Time of Study Wed 6/17/09 16:00 - 17:30 Bicycles Observed during Study Period 12 Pedestrians Observed during Study Period 31 Estimated bikes/day Bicycles Observed during Study Period 207
Sandwich Rd N-S @ Carriage Shop Rd
Date/Time of Study Tue 9/13/11 16:00 - 17:30 Bicycles Observed during Study Period 6 Pedestrians Observed during Study Period 0 Bicycles Observed During Study Period
Sandwich Rd N-S @ Hatchville Rd
Date/Time of Study Tue 9/13/11 16:00 - 17:30 Bicycles Observed during Study Period T Pedestrians Observed during Study Period Date/Time Observed Date/Time of Study Bicycles Observed during Study Period T Pedestrians Observed Date/Time Observed Date/Time of Study Bicycles Observed Date/Time Obse
3036 Falmouth Brick Kiln Rd E-W @ Gifford St
Date/Time of Study Mon 6/4/12 16:00 - 17:30 Bicycles Observed during Study Period 1 Pedestrians Observed during Study Period 0 Estimated bikes/day 7 pedestrians/day 0
Falmouth Woods Hole Rd N-S @ Quissett Campus Driveway
Date/Time of Study Tue 7/3/12 7:00 - 9:00 Bicycles Observed during Study Period 3 Pedestrians Observed during Study Period 2 Estimated bikes/day 10 pedestrians/day
Woods Hole Rd N-S @ Quissett Campus Driveway
Date/Time of Study Tue 7/3/12 16:00 - 18:00 Bicycles Observed during Study Period 2 Pedestrians Observed during Study Period 0 Estimated bikes/day pedestrians/day
3062 Falmouth Worcester Ct N-S @ Spring Bars Rd
Date/Time of Study Thu 7/26/12 16:00 - 17:30 Bicycles Observed during Study Period 27 Pedestrians Observed during Study Period 27 Pedestrians Observed during Study Period 27 Bicycles Observed During St
3041 Falmouth Sandwich Rd N-S @ Brick Kiln Rd
Date/Time of Study Thu 8/2/12 16:00 - 17:30 Bicycles Observed during Study Period 17 Pedestrians Observed during Study Period 3 Estimated bikes/day 113 Estimated bikes/day 113 Pedestrians/day
Rt 28A N-S @ Edgarton Dr
Date/Time of Study Fri 3/21/14 8:00 - 9:00 Bicycles Observed during Study Period O Pedestrians Observed during Study Period O Estimated bikes/day O pedestrians/day
·

Becycles Observed 0 pedestrians Observed 1 stimated 0 pedestrians(day period 1 pedestrians) Becycles Observed 0 pedestrians Observed 1 pedestrians Observed 1 pedestrians) Becycles Observed 0 pedestrians Observed 1 pedestrians Observed 0 pedestrians) Becycles Observed 0 pedes	Site Code Bicycle & Pedestrian Counts from Intersection Data
Mon 3/24/14 16/00 - 17:00 during Study Period 1 Debergion 0 Pedestrians Observed 1 Debergion 0 Debergion 0	
Date/Time of Study Tue 3/25/14 8:40 - 9:40 during Study Period 0 Pedestrians Observed during Study Period 0 bikes/day 0 pedestrians/day 0	bicycles observed 1 Pedestrians observed 1 Estimated 1 Estimated 1
Tue 3/25/14 8:00 - 9:00 during Study Period 0 during Study Period 0 blee/day 0 pedestrians/day 0 blee/day 0 pedestrians/day 0 blee/day 0 pedestrians/day 0 p	Falmouth Thomas B. Landers Rd E-W @ Research Rd
Date/Time of Study Tue 3/25/14 16:00 - 17:00 Bicycles Observed during Study Period 0 Pedestrians Observed during Study Period 0 Date/Time of Study Tue 3/25/14 8:00 - 9:00 Bicycles Observed 0 Pedestrians Observed 0 Date/Time of Study Tue 3/25/14 8:00 - 9:00 Bicycles Observed 0 Pedestrians Observed 0 Date/Time of Study Period 0 Date/Time of Study Tue 3/25/14 Side 0 - 9:00 Bicycles Observed 0 Pedestrians Observed 0 Date/Time of Study Period 0 Date/Time of Study Period 0 Date/Time of Study Date/Time of Study Period 0 Date/Time of Study Date/Time of Study Period 0 Date/Time of Study Period 0 Date	Bicycles Observed \(\hat{\hat{\hat{\hat{\hat{\hat{\hat{
Tue 3/25/14 16:00 - 17:00 during Study Period	Thomas B. Landers Rd E-W @ Research Rd
Date/Time of Study Tue 3/25/14 8:00 - 9:00 during Study Period 0 Pedestrians Observed during Study Period 0 Bicycles Observed	bicycles observed \(\hat{\hat{\hat{\hat{\hat{\hat{\hat{
Tue 3/25/14 8:00 - 9:00 during Study Period Study Detections of St	Falmouth Thomas B. Landers Rd N-S @ Technology Park Dr
Date/Time of Study Tue 3/25/14 16:00 - 17:00 Bicycles Observed during Study Period 0 Pedestrians Observed during Study Period 0 bikes/day 0 pedestrians/day 0 pedestrians/day 0 pedestrians/day 15 pedestrians/day 15 pedestrians/day 20 pedestrians/day 15 pedestrians/day 20 pedestrians/day 15 pedestrians/day 20 pedestrians/day 20 pedestrians/day 15 pedestrians/day 20 pedestrians/day 20 pedestrians/day 15 pedestrians/day 20 pedestrians/day 210 pedestrians/	Bicycles Observed \(\hat{\hat{\hat{\hat{\hat{\hat{\hat{
Tue 3/25/14 16:00 - 17:00 during Study Period	Falmouth Thomas B. Landers Rd N-S @ Technology Park Dr
Date/Time of Study Thu 6/12/14 07:00 - 09:00 during Study Period 3 Pedestrians Observed during Study Period 4 Dikes/day 15 pedestrians/day 20 3065 Falmouth Rt 28 E-W @ Falmouth Heights Rd Date/Time of Study Thu 6/12/14 15:00 - 18:00 Date/Time of Study Bicycles Observed during Study Period 0 Date/Time of Study Thu 6/12/14 07:00 - 09:00 Date/Time of Study Bicycles Observed during Study Period 0 Date/Time of Study Thu 6/12/14 07:00 - 09:00 Date/Time of Study Bicycles Observed 8 Pedestrians Observed during Study Period 24 Dikes/day 40 pedestrians/day 120 3067 Falmouth Rt 28 (Main St) E-W @ Scranton Av Date/Time of Study Thu 6/12/14 15:00 - 18:00 Date/Time of Study Bicycles Observed 31 Pedestrians Observed during Study Period Date/Time of Study Thu 6/12/14 15:00 - 18:00 Date/Time of Study Bicycles Observed 41 Pedestrians Observed Dikes/day 103 Dedestrians/day Date/Time of Study Bicycles Observed Date/Time of Study Bicycles O	Bicycles Observed \(\hat{\hat{\hat{\hat{\hat{\hat{\hat{
Thu 6/12/14 07:00 - 09:00 during Study Period 5 pedestrians/day 15 pedestrians/day 15 pedestrians/day 17 pedestrians/day 17 pedestrians/day 18:00 - 18:00 during Study Period during Study Period 0 bikes/day 17 pedestrians/day 0 pedestrians/day 17 pedestrians/day 18:00 - 18:00 during Study Period 0 bikes/day 17 pedestrians/day 19:00 during Study Period 19:00 during	Rt 28 E-W @ Falmouth Heights Rd
Date/Time of Study Thu 6/12/14 15:00 - 18:00 Bicycles Observed during Study Period 5 Pedestrians Observed during Study Period 0 Bicycles Observed during Study Period 0 Bicycles Observed during Study Period 0 Bicycles Observed Rt 28 (Main St) E-W @ Scranton Av Date/Time of Study Thu 6/12/14 07:00 - 09:00 Bicycles Observed during Study Period 8 Pedestrians Observed 24 Estimated bikes/day 40 Pedestrians/day 120 Bicycles Observed during Study Period 31 Pedestrians Observed during Study Period 63 Bicycles Observed during Study Period 64 Bicycles Observed during Study Period 65 Bicycles Observed 65	Bicycles Observed 2 Pedestrians Observed 1 Estimated 15
Thu 6/12/14 15:00 - 18:00 during Study Period bikes/day 17 pedestrians/day 0 pedestrians/day 120 pedestrians/day 15:00 - 18:00 pedestrians/day 103	Rt 28 E-W @ Falmouth Heights Rd
Date/Time of Study Thu 6/12/14 07:00 - 09:00 Bicycles Observed during Study Period 8 Pedestrians Observed during Study Period 24 Estimated bikes/day 40 pedestrians/day 120 3067 Falmouth Rt 28 (Main St) E-W @ Scranton Av Date/Time of Study Thu 6/12/14 15:00 - 18:00 Bicycles Observed during Study Period 31 Pedestrians Observed during Study Period 63 Estimated bikes/day 103 pedestrians/day 210 Rt 28 E-W @ Sandwich Rd Date/Time of Study Tue 7/15/14 15:00 - 18:00 Bicycles Observed during Study Period during Study Period Date/Time of Study Rt 28 N-S @ Jones Rd (west end) / Ter Heun Date/Time of Study Bicycles Observed 12 Pedestrians Observed 6 Estimated bikes/day Date/Time of Study Bicycles Observed 12 Pedestrians Observed 6 Estimated Date/Time of Study Bicycles Observed 12 Pedestrians Observed 6 Estimated Date/Time of Study Bicycles Observed 12 Pedestrians Observed 6 Estimated Date/Time of Study Bicycles Observed 12 Pedestrians Observed 6 Estimated Date/Time of Study Bicycles Observed 12 Pedestrians Observed 6 Estimated Date/Time Date/Time of Study	bicycles observed F Pedestrians observed A Estimated 17 Estimated
Thu 6/12/14 07:00 - 09:00 during Study Period 8 Pedestrians Observed during Study Period 24 bikes/day 40 pedestrians/day 120 3067 Falmouth Rt 28 (Main St) E-W @ Scranton Av Date/Time of Study Thu 6/12/14 15:00 - 18:00 during Study Period 31 Pedestrians Observed during Study Period 63 bikes/day 103 pedestrians/day 210 Rt 28 E-W @ Sandwich Rd Date/Time of Study Tue 7/15/14 15:00 - 18:00 during Study Period during Study Period Date/Time of Study Rt 28 N-S @ Jones Rd (west end) / Ter Heun Date/Time of Study Bicycles Observed during Study Period Date/Time of Study Pedestrians Observed during Study Period Date/Time of Study Rt 28 N-S @ Jones Rd (west end) / Ter Heun Date/Time of Study Bicycles Observed Date/Time of Study Bicycles Observed Date/Time of Study Pedestrians Observed Date/Time of Study	Rt 28 (Main St) E-W @ Scranton Av
Date/Time of Study Thu 6/12/14 15:00 - 18:00 during Study Period 31 Pedestrians Observed during Study Period 63 Estimated bikes/day 103 pedestrians/day 210 Rt 28 E-W @ Sandwich Rd Date/Time of Study Tue 7/15/14 15:00 - 18:00 during Study Period during Study Period Date/Time of Study Rt 28 N-S @ Jones Rd (west end) / Ter Heun Date/Time of Study Bicycles Observed during Study Period Date/Time of Study Bicycles Observed during Study Period Date/Time of Study Bicycles Observed Date/Time Observed Date/Time of Study Bicycles Observed Date/Time Observed Dat	Bicycles Observed Q Pedestrians Observed QA Estimated AA Estimated AA
Thu 6/12/14 15:00 - 18:00 during Study Period bikes/day 103 pedestrians/day 210 Rt 28 E-W @ Sandwich Rd Date/Time of Study Tue 7/15/14 15:00 - 18:00 Bicycles Observed during Study Period during Study Period during Study Period Date/Time of Study Rt 28 N-S @ Jones Rd (west end) / Ter Heun Date/Time of Study Bicycles Observed Date/Time of Study	Rt 28 (Main St) E-W @ Scranton Av
Date/Time of Study Tue 7/15/14 15:00 - 18:00 Bicycles Observed during Study Period Rt 28 N-S @ Jones Rd (west end) / Ter Heun Date/Time of Study Bicycles Observed during Study Period Rt 28 N-S @ Jones Rd (west end) / Ter Heun Date/Time of Study Bicycles Observed during Study Period Rt 28 N-S @ Jones Rd (west end) / Ter Heun Date/Time of Study Bicycles Observed during Study Period Bicycles Observed during Study Period Rt 28 N-S @ Jones Rd (west end) / Ter Heun Date/Time of Study	Bicycles Observed 94 Pedestrians Observed 69 Estimated 109 Estimated 910
Tue 7/15/14 15:00 - 18:00 during Study Period during Study Period during Study Period bikes/day 0 pedestrians/day 0 Rt 28 N-S @ Jones Rd (west end) / Ter Heun Date/Time of Study Bicycles Observed 12 Pedestrians Observed 6 Estimated 20	3055 Falmouth Rt 28 E-W @ Sandwich Rd
Date/Time of Study Bicycles Observed 19 Pedestrians Observed 6 Estimated 20	Bicycles Observed Pedestrians Observed Estimated 6 Estimated 6
bicycles observed 10 Pedestrians observed 6 Estimated 10 Estimated 10	Rt 28 N-S @ Jones Rd (west end) / Ter Heun
	bicycles observed 40 Pedestrians observed 6 Estimated 40 Estimated 90

Site Code Bicycle & Pedestrian Counts from Intersection Data	
Rt 28 N-S @ Katherine Lee Bates Rd	
Tue 7/22/14 15:00 - 18:00 Bicycles Observed during Study Period Bicycles Observed during Study Period 68 Pedestrians Observed during Study Period 30 Estimated bikes/day pedestrians/day 100)
Rt 28 E-W @ Maravista Av Ext	
Date/Time of Study Wed 7/23/14 15:00 - 18:00 Bicycles Observed during Study Period 19 Pedestrians Observed during Study Period 13 Estimated bikes/day 63 Estimated pedestrians/day 43	ļ
Rt 28 N-S @ Jones Rd (west end) / Ter Heun	
Tue 8/5/14 7:00 - 9:00 Bicycles Observed during Study Period 6 Pedestrians Observed during Study Period 1 Estimated bikes/day 5	
Rt 28 N-S @ Locust St	
Tue 8/12/14 15:00 - 18:00 Bicycles Observed during Study Period 64 Pedestrians Observed during Study Period 103 Estimated bikes/day Estimated bikes/day Pedestrians/day	3
Rt 28 N-S @ Katherine Lee Bates Rd	
Date/Time of Study Wed 8/13/14 7:00 - 9:00 Bicycles Observed during Study Period 8 Pedestrians Observed during Study Period 29 Estimated bikes/day 40 pedestrians/day 145	<u>; </u>
Rt 28 E-W @ Sandwich Rd	
Date/Time of Study Tue 8/19/14 7:00 - 9:00 Bicycles Observed during Study Period 14 Pedestrians Observed during Study Period 27 Estimated bikes/day 70 pedestrians/day 135	<u>;</u>
3066 Falmouth Rt 28 N-S @ Locust St	
Date/Time of Study Thu 8/21/14 07:00 - 09:00 Bicycles Observed during Study Period 24 Pedestrians Observed during Study Period 24 Pedestrians Observed during Study Period 24 Pedestrians Observed during Study Period 24 In the stimated bikes/day 2)
Rt 28 E-W @ Gifford St/King St	
Date/Time of Study Thu 8/21/14 15:00 - 18:00 Bicycles Observed during Study Period 125 Pedestrians Observed during Study Period 130 Estimated bikes/day 417 Pedestrians/day Pedestrians/day	3
3720 Falmouth Rt 28 E-W @ Gifford St/Site Dr	
Date/Time of Study Tue 8/26/14 7:00 - 9:00 Bicycles Observed during Study Period 35 Pedestrians Observed during Study Period 52 Estimated bikes/day 175 Estimated bikes/day 175 Pedestrians/day Pedestrians/day 175	
Rt 28 (Davis Straits) E-W @ Dillingham Av/Spring Bars Rd	
Date/Time of Study Tue 8/26/14 15:00 - 18:00 Bicycles Observed during Study Period Pedestrians Observed during Study Period 18 Estimated bikes/day 97 Estimated bikes/day pedestrians/day	
Rt 28 E-W @ Maravista Av Ext	
Date/Time of Study Thu 9/4/14 7:00 - 9:00 Bicycles Observed during Study Period 12 Pedestrians Observed during Study Period 10 Estimated bikes/day 60 Estimated bikes/day 50	

Site Code Bicycle & Pedestrian Counts from Intersection Data	
Rt 28 (Davis Straits) E-W @ Dillingham Av/Spring Bars Rd	
Tue 9/16/14 7:00 - 9:00 Bicycles Observed during Study Period 5 Pedestrians Observed during Study Period 5 Estimated pedestrians/day 25 Estimated bikes/day 25 Pedestrians/day 25	
Rt 151 E-W @ Rt 28 NB Onramp/Offramp	
Date/Time of Study Thu 6/18/15 16:00 - 18:00 Bicycles Observed during Study Period Pedestrians Observed during Study Period Defending Study Period	
Rt 151 E-W @ Rt 28 SB Onramp/Offramp	
Date/Time of Study Thu 6/18/15 16:00 - 18:00 Bicycles Observed during Study Period 1 Pedestrians Observed during Study Period 0 Estimated bikes/day 5 pedestrians/day	
Rt 151 E-W @ Rt 28 NB Onramp/Offramp	
Date/Time of Study Mon 6/22/15 7:00 - 9:00 Bicycles Observed during Study Period Dedestrians Observed during Study Period The pedestrians Observed during Study Period Dedestrians Observed during Study Period Dedestrians Observed bikes/day Dedestri	
Rt 151 E-W @ Rt 28 SB Onramp/Offramp	
Date/Time of Study Mon 6/22/15 7:00 - 9:00 Bicycles Observed during Study Period 4 Pedestrians Observed during Study Period 4 Pedestrians Observed during Study Period 4 Estimated bikes/day 20 pedestrians/day 20	
Rt 28 E-W @ Maravista Av	
Date/Time of Study Tue 7/7/15 16:00 - 17:30 Bicycles Observed during Study Period 19 Pedestrians Observed during Study Period 10 Estimated bikes/day 127 Estimated bikes/day 127 Pedestrians/day 67	
Falmouth Rt 28 E-W @ Shore St	
Date/Time of Study Tue 7/14/15 7:30 - 9:00 Bicycles Observed during Study Period 23 Pedestrians Observed during Study Period 38 Estimated bikes/day Estimated bikes/day 153 Pedestrians/day	
Falmouth Rt 28 E-W @ Shore St	
Date/Time of Study Tue 7/21/15 16:00 - 17:30 Bicycles Observed during Study Period 48 Pedestrians Observed during Study Period 161 Estimated bikes/day pedestrians/day 1073	
3061 Falmouth Jones Rd E-W @ Gifford St	
Date/Time of Study Wed 7/29/15 16:00 - 17:30 Bicycles Observed during Study Period 22 Pedestrians Observed during Study Period 4 Dikes/day Estimated bikes/day pedestrians/day	
3878 Falmouth Rt 28 E-W @ Gifford St/King St	
Date/Time of Study Tue 8/4/15 7:00 - 9:00 Bicycles Observed during Study Period 47 Pedestrians Observed during Study Period 43 Estimated bikes/day 235 Pedestrians/day Pedestrians/day 215	
Rt 28 E-W @ Falmouth Mall Entrance	
Date/Time of Study Wed 8/12/15 16:00 - 17:30 Bicycles Observed during Study Period 30 Pedestrians Observed during Study Period 18 Estimated bikes/day 200 Pedestrians/day 120	

Site Code Bicycle & Pedestrian Counts from Intersection Data
Rt 28 E-W @ Maravista Av
Date/Time of Study Mon 8/17/15 7:30 - 9:00 Bicycles Observed during Study Period 16 Pedestrians Observed during Study Period 5 Estimated bikes/day 107 Estimated bikes/day 107 pedestrians/day 33
Rt 28 E-W @ Falmouth Mall Entrance
Date/Time of Study Tue 8/18/15 7:30 - 9:00 Bicycles Observed during Study Period 20 Pedestrians Observed during Study Period 17 Estimated bikes/day pedestrians/day 133 Estimated pedestrians/day
Rt 28 E-W @ Seacoast Shores Blvd
Date/Time of Study Thu 6/29/17 7:00 - 19:00 Bicycles Observed during Study Period 19 Pedestrians Observed during Study Period 8 Estimated bikes/day 16 Pedestrians/day 7
Rt 28 E-W @ Seacoast Shores Blvd
Date/Time of Study Wed 10/11/17 7:00 - 19:00 Bicycles Observed during Study Period 13 Pedestrians Observed during Study Period 8 Estimated bikes/day 11 pedestrians/day 7
Falmouth Rt 28 E-W @ Shore St
Date/Time of Study Wed 5/29/19 15:00 - 18:00 Bicycles Observed during Study Period 0 Pedestrians Observed during Study Period 216 Estimated bikes/day 0 Pedestrians/day 720
Rt 28 E-W @ Jones Rd (east end) / Worcester Ct
Date/Time of Study Tue 6/11/19 15:00 - 18:00 Bicycles Observed during Study Period Pedestrians Observed during Study Period 41 Estimated bikes/day Dedestrians/day 137
Falmouth Rt 28 E-W @ Shore St
Date/Time of Study Fri 6/14/19 7:00 - 9:00 Bicycles Observed during Study Period 20 Pedestrians Observed during Study Period 115 Estimated bikes/day 100 Estimated bikes/day Fri 6/14/19 Bicycles Observed during Study Period 575
Rt 28 E-W @ Jones Rd (east end) / Worcester Ct
Date/Time of Study Wed 8/14/19 7:00 - 9:00 Bicycles Observed during Study Period 13 Pedestrians Observed during Study Period 16 Estimated bikes/day 65 Estimated bikes/day 65 pedestrians/day 80
Falmouth Rt 151 E-W @ Currier Rd
Date/Time of Study Tue 10/29/19 7:00 - 9:00 Bicycles Observed during Study Period Output Dedestrians Observed during Study Period Output Dedestrians Observed during Study Period Output Dedestrians Observed bikes/day Output Dedestrians/day Dedestrians/day Dedestrians/day
Falmouth Rt 151 E-W @ Currier Rd
Date/Time of Study Fri 11/1/19 11:00 - 13:00 Bicycles Observed during Study Period 2 Pedestrians Observed during Study Period 0 Estimated bikes/day 10 Estimated bikes/day 10 pedestrians/day 0
3757 Falmouth Rt 151 E-W @ Currier Rd
Date/Time of Study Tue 11/5/19 16:00 - 18:00 Bicycles Observed during Study Period O Pedestrians Observed during Study Period O Estimated bikes/day O pedestrians/day

Site Code Bicycle & Pedestrian Counts from Intersection Data
2513 Harwich Rt 137 N-S @ Pleasant Bay Rd
Date/Time of Study Wed 9/30/09 7:00 - 9:00 Bicycles Observed during Study Period 3 Pedestrians Observed during Study Period 0 Estimated bikes/day 15 pedestrians/day
2513 Harwich Rt 137 N-S @ Pleasant Bay Rd
Date/Time of Study Thu 10/1/09 16:00 - 18:00 Bicycles Observed during Study Period Pedestrians Observed during Study Period DESTIMATED Estimated bikes/day Dedestrians/day Dedestrians/day
2548 Harwich Rt 137 N-S @ Rt 39
Date/Time of Study Tue 6/29/10 16:00 - 17:00 Bicycles Observed during Study Period 6 Pedestrians Observed during Study Period 1 Estimated bikes/day 60 pedestrians/day 10
2570 Harwich Rt 124 N-S @ Queen Anne Rd
Thu 3/8/12 11:00 - 12:00 Bicycles Observed during Study Period 1 Pedestrians Observed during Study Period 0 Estimated bikes/day 10 Estimated bikes/day 10 pedestrians/day
2570 Harwich Rt 124 N-S @ Queen Anne Rd
Date/Time of Study Tue 4/10/12 12:00 - 13:00 Bicycles Observed during Study Period O Pedestrians Observed during Study Period O Estimated bikes/day D pedestrians/day
2513 Harwich Rt 137 N-S @ Pleasant Bay Rd
Date/Time of Study Thu 5/29/14 16:30 - 18:00 Bicycles Observed during Study Period O Pedestrians Observed during Study Period O Estimated bikes/day D pedestrians/day
Rt 137 N-S @ Rt 6 EB Ramp
Date/Time of Study Thu 5/29/14 16:30 - 18:00 Bicycles Observed during Study Period 1 Pedestrians Observed during Study Period 0 Estimated bikes/day 7 pedestrians/day
2503 Harwich Rt 137 N-S @ Rt 6 Ramp WB
Date/Time of Study Tue 6/3/14 07:30 - 09:00 Bicycles Observed during Study Period Output Dedestrians Observed during Study Period Output Dedestrians Observed during Study Period Output Dedestrians Observed bikes/day Dedestrians/day Dedestrians/day
2503 Harwich Rt 137 N-S @ Rt 6 Ramp WB
Date/Time of Study Thu 6/5/14 16:30 - 18:00 Bicycles Observed during Study Period 1 Pedestrians Observed during Study Period 0 Estimated bikes/day 7 Estimated pedestrians/day
2513 Harwich Rt 137 N-S @ Pleasant Bay Rd
Date/Time of Study Thu 6/5/14 07:30 - 09:00 Bicycles Observed during Study Period 2 Pedestrians Observed during Study Period 2 Estimated bikes/day 13 Estimated pedestrians/day 13
Rt 137 N-S @ Hess/ Stop and Shop
Date/Time of Study Tue 7/8/14 07:00 - 09:00 Bicycles Observed during Study Period Tue 7/8/14 07:00 - 09:00 Bicycles Observed during Study Period Tue 7/8/14 07:00 - 09:00 Bicycles Observed during Study Period Tue 7/8/14 07:00 - 09:00 Bicycles Observed during Study Period Tue 7/8/14 07:00 - 09:00 Bicycles Observed during Study Period Tue 7/8/14 07:00 - 09:00 Tue 7/8/14 07:00 - 09:00 Bicycles Observed during Study Period Tue 7/8/14 07:00 - 09:00 Bicycles Observed during Study Period Tue 7/8/14 07:00 - 09:00

Site Code Bicycle & Pedestrian Counts from Intersection Data
Rt 137 N-S @ Hess/ Stop and Shop
Date/Time of Study Tue 7/15/14 16:00 - 17:30 Bicycles Observed during Study Period 16 Pedestrians Observed during Study Period 0 Estimated bikes/day pedestrians/day pedestrians/day
Rt. 137 N-S @ Continental Drive
Date/Time of Study Wed 8/6/14 7:00 - 9:00 Bicycles Observed during Study Period 8 Pedestrians Observed during Study Period 5 Estimated bikes/day 40 pedestrians/day
2512 Harwich Rt 39 N-S @ Pleasant Bay Rd
Date/Time of Study Thu 8/7/14 7:00 - 9:00 Bicycles Observed during Study Period Pedestrians Observed during Study Period Dikes/day Estimated bikes/day Dikes/day
2512 Harwich Rt 39 N-S @ Pleasant Bay Rd
Date/Time of Study Tue 8/12/14 16:00 - 17:30 Bicycles Observed during Study Period Dedestrians Observed during Study Period Dedestrians Observed during Study Period Dedestrians Observed bikes/day Dedestrians/day Dedestrians Observed bikes/day Dedestrians/day
3099 Harwich Cape Cod Rail Trail E-W @ Chatham Spur
Date/Time of Study Thu 7/7/16 11:15 - 13:15 Bicycles Observed during Study Period 444 Pedestrians Observed during Study Period 17 Estimated bikes/day 2220 Estimated bikes/day pedestrians/day Pedestrians/day
3100 Harwich South St N-S @ Miles St
Date/Time of Study Tue 7/18/17 11:00 - 13:00 Bicycles Observed during Study Period 23 Pedestrians Observed during Study Period 5 Estimated bikes/day pedestrians/day pedestrians/day
3100 Harwich South St N-S @ Miles St
Date/Time of Study Tue 7/18/17 16:00 - 17:30 Bicycles Observed during Study Period 14 Pedestrians Observed during Study Period 5 Estimated bikes/day 93 Estimated bikes/day pedestrians/day 33
3101 Harwich Miles St N-S @ Pleasant St
Date/Time of Study Tue 8/15/17 11:00 - 13:00 Bicycles Observed during Study Period Pedestrians Observed during Study Period Pedestrians Observed during Study Period 24 Estimated bikes/day Pedestrians/day Estimated pedestrians/day
3101 Harwich Miles St N-S @ Pleasant St
Date/Time of Study Tue 8/15/17 16:00 - 16:30 Bicycles Observed during Study Period 2 Pedestrians Observed during Study Period 6 Estimated bikes/day 40 Estimated pedestrians/day 120
2548 Harwich Rt 137 N-S @ Rt 39
Date/Time of Study Wed 4/4/18 15:00 - 17:00 Bicycles Observed during Study Period O Pedestrians Observed during Study Period 1 Estimated bikes/day D D D D D D D D D D D D D
2933 Mashpee Rt 130 E-W @ Great Neck Rd N
Date/Time of Study Tue 6/2/09 7:15 - 9:00 Bicycles Observed during Study Period 3 Pedestrians Observed during Study Period 0 Estimated bikes/day 17 Estimated bikes/day 17 pedestrians/day

Site Code Bicycle & Pedestrian Counts from Intersection Data	
3807 Mashpee Great Neck Rd N N-S @ Old Barnstable Rd	
Date/Time of Study Tue 6/2/09 7:00 - 9:15 Bicycles Observed during Study Period Pedestrians Observed during Study Period 5 Estimated bikes/day pedestrians/day 22	?
2940 Mashpee Great Neck Rd N N-S @ Meetinghouse Rd	
Date/Time of Study Sun 6/14/09 11:00 - 13:00 Bicycles Observed during Study Period Pedestrians Observed during Study Period 8 Estimated bikes/day pedestrians/day	
3004 Mashpee Rt 151 E-W @ Old Barnstable Rd	
Date/Time of Study Tue 8/9/11 16:00 - 18:00 Bicycles Observed during Study Period Tue 8/9/11 16:00 - 18:00 Bicycles Observed during Study Period Tue 8/9/11 16:00 - 18:00 Bicycles Observed during Study Period Tue 8/9/11 16:00 - 18:00 Bicycles Observed during Study Period Tue 8/9/11 16:00 - 18:00 Bicycles Observed during Study Period Tue 8/9/11 16:00 - 18:00 Bicycles Observed during Study Period Tue 8/9/11 16:00 - 18:00 Bicycles Observed during Study Period Tue 8/9/11 16:00 - 18:00 Bicycles Observed during Study Period Tue 8/9/11 16:00 - 18:00 Bicycles Observed during Study Period Tue 8/9/11 16:00 - 18:00 Bicycles Observed during Study Period Tue 8/9/11 16:00 - 18:00 Bicycles Observed during Study Period Tue 8/9/11 16:00 - 18:00 Bicycles Observed during Study Period Tue 8/9/11 16:00 - 18:00 Bicycles Observed during Study Period Tue 8/9/11 16:00 - 18:00 Bicycles Observed during Study Period Bicycles Observed during Study Period Tue 8/9/11 16:00 - 18:00 Bicycles Observed during Study Period	
3004 Mashpee Rt 151 E-W @ Old Barnstable Rd	
Thu 8/11/11 7:00 - 9:00 Bicycles Observed during Study Period 1 Pedestrians Observed during Study Period 4 Estimated bikes/day 5 Estimated pedestrians/day 20)
Rt 151 E-W @ Jobs Fishing Rd/Frank Hicks Dr	
Date/Time of Study Tue 8/16/11 16:15 - 18:00 Bicycles Observed during Study Period 3 Pedestrians Observed during Study Period 3 Estimated bikes/day 17 pedestrians/day 17	<u>'</u>
3848 Mashpee Rt 151 N-S @ Ninigret Av	
Tue 8/16/11 16:15 - 18:00 Bicycles Observed during Study Period 1 Pedestrians Observed during Study Period 1 Estimated bikes/day 6 Estimated pedestrians/day 6	
Rt 151 E-W @ Jobs Fishing Rd/Frank Hicks Dr	
Date/Time of Study Wed 8/17/11 7:00 - 9:00 Bicycles Observed during Study Period Pedestrians Observed during Study Period 4 Estimated bikes/day pedestrians/day Estimated pedestrians/day	
3848 Mashpee Rt 151 N-S @ Ninigret Av	
Date/Time of Study Wed 8/17/11 7:00 - 9:00 Bicycles Observed during Study Period Med 8/17/11 7:00 - 9:00 Bicycles Observed during Study Period Bicycles Observed d	,
3004 Mashpee Rt 151 E-W @ Old Barnstable Rd	
Date/Time of Study Tue 10/18/11 7:00 - 9:00 Bicycles Observed during Study Period 4 Pedestrians Observed during Study Period 5 Estimated bikes/day 20 Estimated bikes/day 20 pedestrians/day	
3004 Mashpee Rt 151 E-W @ Old Barnstable Rd	
Date/Time of Study Tue 10/25/11 14:00 - 18:00 Bicycles Observed during Study Period 13 Pedestrians Observed during Study Period 21 Estimated bikes/day 33 Estimated pedestrians/day 53	
3854 Mashpee Rt 151 E-W @ Algonquin Ave	
Date/Time of Study Wed 6/5/13 16:00 - 17:30 Bicycles Observed during Study Period 2 Pedestrians Observed during Study Period 0 bikes/day 13 Estimated pedestrians/day 0	

Site Code Bicycle & Pedestrian Counts from Intersection Data
Rt 151 E-W @ James Circle/ Winslow Dr
Date/Time of Study Wed 6/5/13 16:00 - 17:30 Bicycles Observed during Study Period 2 Pedestrians Observed during Study Period 0 Estimated bikes/day 13 Estimated pedestrians/day 0
1010 Mashpee Rt 151 E-W @ Mashpee Commons Entrance
Date/Time of Study Wed 6/26/13 16:00 - 17:30 Bicycles Observed during Study Period 1 Pedestrians Observed during Study Period 21 Pedestrians Observed during Study Period 52 Bicycles Observed during Study Period 52 Bicycles Observed during Study Period 52 Bicycles Observed during Study Period 54 Carbon 1 Study Period 54 Carb
1010 Mashpee Rt 151 E-W @ Mashpee Commons Entrance
Date/Time of Study Tue 6/24/14 15:00 - 18:00 Bicycles Observed during Study Period 13 Pedestrians Observed during Study Period 58 Estimated bikes/day 43 Pedestrians/day 193
1010 Mashpee Rt 151 E-W @ Mashpee Commons Entrance
Date/Time of Study Wed 6/25/14 07:00 - 09:00 Bicycles Observed during Study Period 3 Pedestrians Observed during Study Period 6 Estimated bikes/day 15 Pedestrians/day 10 Pedestrians Observed during Study Period 10 Pedestrians Observed bikes/day
3854 Mashpee Rt 151 E-W @ Algonquin Ave
Date/Time of Study Tue 8/5/14 15:00 - 18:00 Bicycles Observed during Study Period Tue 8/5/14 15:00 - 18:00 Bicycles Observed during Study Period Tue 8/5/14 15:00 - 18:00 Bicycles Observed during Study Period Tue 8/5/14 15:00 - 18:00 Bicycles Observed during Study Period Tue 8/5/14 15:00 - 18:00 Date/Time of Study Bicycles Observed during Study Period Tue 8/5/14 15:00 - 18:00 Date/Time of Study Bicycles Observed during Study Period Tue 8/5/14 15:00 - 18:00 Date/Time of Study Bicycles Observed during Study Period Tue 8/5/14 15:00 - 18:00 Date/Time of Study Date/
3004 Mashpee Rt 151 E-W @ Old Barnstable Rd
Date/Time of Study Wed 8/6/14 7:00 - 9:00 Bicycles Observed during Study Period The pedestrians Observed bikes/day The pedestrians Observed during Study Period The pedestrians Observed bikes/day The pedestrians Observed during Study Period The pedestrians Observed bikes/day The pedestrians Observed during Study Period The pedestrians Observed bikes/day The pedestrians Observed during Study Period The pedestrians Observed bikes/day The pedestrians Observed during Study Period The pedestrians Observed bikes/day The pedestrians Observed during Study Period The pedestrians Observed bikes/day The pedestrians Observed during Study Period The pedestrians Observed bikes/day The pedestrians Observed bi
3004 Mashpee Rt 151 E-W @ Old Barnstable Rd
Date/Time of Study Thu 8/7/14 15:00 - 18:00 Bicycles Observed during Study Period Thu 8/7/14 15:00 - 18:00 Bicycles Observed during Study Period Thu 8/7/14 15:00 - 18:00 Bicycles Observed during Study Period Thu 8/7/14 15:00 - 18:00 Bicycles Observed during Study Period Thu 8/7/14 15:00 - 18:00 Bicycles Observed during Study Period Thu 8/7/14 15:00 - 18:00 Bicycles Observed during Study Period Thu 8/7/14 15:00 - 18:00
3854 Mashpee Rt 151 E-W @ Algonquin Ave
Date/Time of Study Thu 8/7/14 07:00 - 09:00 Bicycles Observed during Study Period 3 Pedestrians Observed during Study Period 1 Estimated bikes/day 15 Estimated bikes/day 5
Rt 151 E-W @ James Circle/ Winslow Dr
Date/Time of Study Wed 8/13/14 7:00 - 9:00 Bicycles Observed during Study Period O Pedestrians Observed during Study Period O Estimated bikes/day O Pedestrians/day O D D D D D D D D D D D D
3864 Mashpee Great Neck Rd S N-S @ Donna's Ln
Date/Time of Study Wed 8/27/14 15:00 - 18:00 Bicycles Observed during Study Period T Pedestrians Observed during Study Period T Pedestrians Observed during Study Period T Pedestrians Observed during Study Period T Bicycles Observed during Study Period T Pedestrians Observed bikes/day T Bicycles Observed during Study Period T Pedestrians Observed D Bicycles Observed during Study Period T Bicycles Observed during Study Period T Bicycles Observed D Bicycles
3855 Mashpee Rt 151 E-W @ James Circle/ Winslow Dr
Date/Time of Study Thu 8/28/14 15:00 - 18:00 Bicycles Observed during Study Period 2 Pedestrians Observed during Study Period 0 bikes/day 7 Estimated pedestrians/day 0

Site Code Bicycle & Pedestrian Counts from Intersection Data
1118 Mashpee Rt 28 E-W @ Industrial Dr
Date/Time of Study Tue 7/7/15 7:00 - 9:00 Bicycles Observed during Study Period Output Pedestrians Observed during Study Period Output Pedestrians Observed during Study Period Output Defense of Study Pedestrians Observed during Study Period Output Defense of Study Defen
1118 Mashpee Rt 28 E-W @ Industrial Dr
Date/Time of Study Mon 7/20/15 16:00 - 17:30 Bicycles Observed during Study Period Output Dedestrians Observed during Study Period 1 Estimated bikes/day Dedestrians/day Fedestrians Observed during Study Period Output Dedestrians Observed bikes/day Output Dedestrians Observed during Study Period Output Description D
Rt 151 E-W @ Jobs Fishing Rd/Frank Hicks Dr
Date/Time of Study Mon 8/31/15 07:00 - 09:00 Bicycles Observed during Study Period Output Dedestrians Observed during Study Period
Rt 151 N-S @ Ninigret Av
Date/Time of Study Tue 9/1/15 16:00 - 18:00 Bicycles Observed during Study Period 7 Pedestrians Observed during Study Period 3 Estimated bikes/day 35 Estimated bikes/day 55 pedestrians/day 15
3848 Mashpee Rt 151 N-S @ Ninigret Av
Date/Time of Study Thu 9/3/15 7:00 - 9:00 Bicycles Observed during Study Period O Pedestrians Observed during Study Period O Estimated bikes/day O Pedestrians/day
Rt 151 E-W @ Jobs Fishing Rd/Frank Hicks Dr
Date/Time of Study Tue 9/8/15 16:00 - 18:00 Bicycles Observed during Study Period Pedestrians Observed during Study Period Pedestrians Observed during Study Period Dikes/day Estimated bikes/day Dedestrians/day
3098 Mashpee Rt 28 E-W @ Sampsons Mill Rd
Date/Time of Study Wed 8/17/16 16:00 - 17:30 Bicycles Observed during Study Period 0 Pedestrians Observed during Study Period 2 Estimated bikes/day 0 Fedestrians/day 13
2982 Mashpee Rt 28 E-W @ Ashers Path/Orchard Av
Date/Time of Study Tue 8/23/16 16:00 - 17:30 Bicycles Observed during Study Period 1 Pedestrians Observed during Study Period 0 bikes/day 7 Estimated bikes/day 7 pedestrians/day 0
2936 Mashpee Rt 130 N-S @ Sandwich-Cotuit Rd
Date/Time of Study Tue 11/8/16 16:00 - 17:30 Bicycles Observed during Study Period 1 Pedestrians Observed during Study Period 8 Estimated bikes/day 7 pedestrians/day 53
Rt 28 E-W @ Noisy Hole Rd/Trinity Pl
Date/Time of Study Tue 8/1/17 7:00 - 19:00 Bicycles Observed during Study Period 16 Pedestrians Observed during Study Period 6 Estimated bikes/day 13 Estimated bikes/day 5
3104 Mashpee Rt 28 E-W @ Bowdoin Rd
Date/Time of Study Tue 8/1/17 7:00 - 19:00 Bicycles Observed during Study Period 11 Pedestrians Observed during Study Period 11 Pedestrians Observed bikes/day 9 Estimated bikes/day 9 pedestrians/day 9

Site Code Bicycle & Pedestrian Counts from Intersection Data
3105 Mashpee Rt 28 E-W @ Cape Dr
Date/Time of Study Thu 8/3/17 16:00 - 17:30 Bicycles Observed during Study Period Pedestrians Observed during Study Period Bicycles Observed during Study Period Dedestrians Observed bikes/day Estimated bikes/day Dedestrians/day
3004 Mashpee Rt 151 E-W @ Old Barnstable Rd
Date/Time of Study Tue 10/3/17 7:00 - 9:00 Bicycles Observed during Study Period 1 Pedestrians Observed during Study Period 3 Estimated bikes/day 5 pedestrians/day
3004 Mashpee Rt 151 E-W @ Old Barnstable Rd
Date/Time of Study Tue 10/3/17 16:00 - 18:00 Bicycles Observed during Study Period Tue 10/3/17 16:00 - 18:00 Bicycles Observed during Study Period Bicycles Observed during Study Period
1012 Mashpee Commons Site dr #1 E
Date/Time of Study Thu 6/7/18 16:00 - 18:00 Bicycles Observed during Study Period 1 Pedestrians Observed during Study Period 0 Estimated bikes/day 5 Pedestrians/day
3807 Mashpee Great Neck Rd N N-S @ Old Barnstable Rd
Date/Time of Study Wed 6/13/18 16:00 - 18:00 Bicycles Observed during Study Period 1 Pedestrians Observed during Study Period 4 Estimated bikes/day 5 pedestrians/day
Rt 151 E-W @ Jobs Fishing Rd/Frank Hicks Dr
Date/Time of Study Thu 6/14/18 16:00 - 18:00 Bicycles Observed during Study Period 10 Pedestrians Observed during Study Period 7 Estimated bikes/day 50 pedestrians/day 35
1013 Mashpee Commons Site Dr #2 W
Date/Time of Study Wed 6/20/18 16:00 - 18:00 Bicycles Observed during Study Period 2 Pedestrians Observed during Study Period 0 Estimated bikes/day 10 Estimated bikes/day 10 Pedestrians/day
1216 Mashpee Rt 28 N-S @ Job's Fishing Rd / Donna's Ln
Date/Time of Study Thu 6/21/18 16:00 - 18:00 Bicycles Observed during Study Period 12 Pedestrians Observed during Study Period 42 Estimated bikes/day 60 pedestrians/day
3864 Mashpee Great Neck Rd S N-S @ Donna's Ln
Date/Time of Study Wed 6/27/18 16:00 - 18:00 Bicycles Observed during Study Period 8 Pedestrians Observed during Study Period 13 Estimated bikes/day 40 Estimated pedestrians/day 65
Mashpee Rt 28 E-W @ Meetinghouse Rd
Date/Time of Study Wed 8/15/18 16:00 - 18:00 Bicycles Observed during Study Period 0 Pedestrians Observed during Study Period 1 Estimated bikes/day 0 pedestrians/day 5
1010 Mashpee Rt 151 E-W @ Mashpee Commons Entrance
Date/Time of Study Tue 8/21/18 16:00 - 18:00 Bicycles Observed during Study Period 3 Pedestrians Observed during Study Period 18 Estimated bikes/day 15 Estimated bikes/day pedestrians/day pedestrians/day

Site Code Bicycle & Pedestrian Counts from Intersection Data
1014 Mashpee Rt 28 E-W @ Shellback Way
Date/Time of Study Tue 10/9/18 16:00 - 18:00 Bicycles Observed during Study Period Tue 10/9/18 16:00 - 18:00 Bicycles Observed during Study Period Tue 10/9/18 16:00 - 18:00 Bicycles Observed during Study Period Tue 10/9/18 16:00 - 18:00 Bicycles Observed during Study Period Tue 10/9/18 16:00 - 18:00 Tue 10/9/18 16:00 - 18:00 Bicycles Observed during Study Period Tue 10/9/18 16:00 - 18:00 Tue 10/9/18 16:00 - 18:00 Bicycles Observed during Study Period Tue 10/9/18 16:00 - 18:00 Bicycles Observed during Study Period Tue 10/9/18 16:00 - 18:00
3864 Mashpee Great Neck Rd S N-S @ Donna's Ln
Date/Time of Study Tue 10/16/18 8:00 - 18:00 Bicycles Observed during Study Period Tue 10/16/18 8:00 - 18:00 Bicycles Observed during Study Period Tue 10/16/18 8:00 - 18:00 Bicycles Observed during Study Period Study Period Tue 10/16/18 8:00 - 18:00 Bicycles Observed during Study Period Tue 10/16/18 8:00 - 18:00 Bicycles Observed during Study Period Tue 10/16/18 8:00 - 18:00 Bicycles Observed during Study Period Tue 10/16/18 8:00 - 18:00 Bicycles Observed during Study Period Tue 10/16/18 8:00 - 18:00 Bicycles Observed during Study Period Tue 10/16/18 8:00 - 18:00 Bicycles Observed during Study Period Tue 10/16/18 8:00 - 18:00
3864 Mashpee Great Neck Rd S N-S @ Donna's Ln
Date/Time of Study Thu 6/20/19 8:00 - 18:00 Bicycles Observed during Study Period 24 Pedestrians Observed during Study Period 16 Estimated bikes/day 24 Pedestrians Observed during Study Period 16
3807 Mashpee Great Neck Rd N N-S @ Old Barnstable Rd
Thu 8/15/19 8:00 - 18:00 Bicycles Observed during Study Period 20 Pedestrians Observed during Study Period 15 Estimated bikes/day 20 Estimated bikes/day 20 pedestrians/day 15
2933 Mashpee Rt 130 E-W @ Great Neck Rd N
Date/Time of Study Mon 9/16/19 16:00 - 18:00 Bicycles Observed during Study Period O Pedestrians Observed during Study Period 14 Estimated bikes/day O Pedestrians/day 70
3004 Mashpee Rt 151 E-W @ Old Barnstable Rd
Date/Time of Study Wed 10/30/19 7:00 - 9:00 Bicycles Observed during Study Period Pedestrians Observed during Study Period 8 Estimated bikes/day pedestrians/day
2974 Mashpee Great Neck Rd N N-S @ Lowell Rd
Date/Time of Study Fri 11/1/19 7:00 - 9:00 Bicycles Observed during Study Period 1 Pedestrians Observed during Study Period 0 Estimated bikes/day 5 pedestrians/day
3004 Mashpee Rt 151 E-W @ Old Barnstable Rd
Date/Time of Study Fri 11/1/19 11:00 - 13:00 Bicycles Observed during Study Period 2 Pedestrians Observed during Study Period 1 Estimated bikes/day 10 Estimated bikes/day 10 pedestrians/day 5
2974 Mashpee Great Neck Rd N N-S @ Lowell Rd
Date/Time of Study Tue 11/5/19 11:00 - 13:00 Bicycles Observed during Study Period 2 Pedestrians Observed during Study Period 0 bikes/day 10 Estimated bikes/day 10 Pedestrians/day 0
2974 Mashpee Great Neck Rd N N-S @ Lowell Rd
Date/Time of Study Tue 11/5/19 16:00 - 18:00 Bicycles Observed during Study Period O Pedestrians Observed during Study Period O Estimated bikes/day O Pedestrians/day O D D D D D D D D D D D D
3004 Mashpee Rt 151 E-W @ Old Barnstable Rd
Date/Time of Study Wed 11/6/19 14:00 - 16:00 Bicycles Observed during Study Period 0 Pedestrians Observed during Study Period 0 Pedestrians Observed during Study Period 0 Discrete 191 Estimated bikes/day 0 Pedestrians/day 0 Pedestrians/day 0 Pedestrians/day 0 Pedestrians/day 0 Pedestrians Observed during Study Period 0 Pedestrians Observed during Study Period 0 Pedestrians Observed during Study Period 0 Note: The stimated bikes/day 0 Pedestrians Observed during Study Period 0 Pedestrians Observed 0 Note: The stimated bikes/day 0 Pedestrians Observed 0 Note: The stimated observed 0 Note: The stimated 0 Note: Th

Site Code Bicycle & Pedestrian Counts from Intersection Data
3807 Mashpee Great Neck Rd N N-S @ Old Barnstable Rd
Date/Time of Study Wed 11/6/19 7:00 - 9:00 Bicycles Observed during Study Period Pedestrians Observed during Study Period Dedestrians Observed bikes/day Estimated bikes/day pedestrians/day
3807 Mashpee Great Neck Rd N N-S @ Old Barnstable Rd
Date/Time of Study Wed 11/6/19 11:00 - 13:00 Bicycles Observed during Study Period 4 Pedestrians Observed during Study Period 1 Estimated bikes/day 20 Estimated pedestrians/day 5
3807 Mashpee Great Neck Rd N N-S @ Old Barnstable Rd
Date/Time of Study Tue 11/19/19 16:00 - 18:00 Bicycles Observed during Study Period O Pedestrians Observed during Study Period 4 Estimated bikes/day pedestrians/day D Pedestrians Observed during Study Period D D D D D D D D D D D D D
Orleans Rt 28 N-S @ Rt 39/Quanset Rd
Date/Time of Study Tue 7/20/10 7:00 - 9:00 Bicycles Observed during Study Period Tue 7/20/10 7:00 - 9:00 Tue 7/20/10 7:00 - 9:00 Bicycles Observed during Study Period Tue 7/20/10 7:00 - 9:00 Tue 7/20/10 7:00 - 9:00 Bicycles Observed during Study Period Tue 7/20/10 7:00 - 9:00 Tue 7/20/1
Orleans Rt 28 N-S @ Rt 39/Quanset Rd
Date/Time of Study Tue 7/20/10 16:00 - 18:00 Bicycles Observed during Study Period 7 Pedestrians Observed during Study Period 6 Estimated bikes/day 35 Estimated bikes/day pedestrians/day
Orleans Rt 6A E-W @ Main St
Date/Time of Study Thu 11/18/10 16:00 - 17:00 Bicycles Observed during Study Period 6 Dedestrians Observed during Study Period 14 Dedestrians Observed bikes/day 60 Estimated bikes/day pedestrians/day pedestrians/day
3846 Orleans Rt 6A E-W @ Cove Rd
Date/Time of Study Thu 11/18/10 16:00 - 17:00 Bicycles Observed during Study Period Pedestrians Observed during Study Period 6 Estimated bikes/day pedestrians/day
Orleans Rt 6A E-W @ Main St
Date/Time of Study Mon 6/20/11 16:00 - 17:30 Bicycles Observed during Study Period 80 Pedestrians Observed during Study Period 42 Estimated bikes/day Fedestrians/day Estimated bikes/day Pedestrians/day
Orleans Rt 6A E-W @ Main St
Date/Time of Study Wed 6/22/11 7:00 - 9:00 Bicycles Observed during Study Period 18 Pedestrians Observed during Study Period 18 Estimated bikes/day pedestrians/day 90 Fedestrians/day
2359 Orleans Rt 28 N-S @ Main St
Date/Time of Study Tue 7/26/11 16:00 - 17:30 Bicycles Observed during Study Period 44 Pedestrians Observed during Study Period 19 Estimated bikes/day 293 Estimated bikes/day pedestrians/day
2359 Orleans Rt 28 N-S @ Main St
Date/Time of Study Thu 7/28/11 7:00 - 9:00 Bicycles Observed during Study Period Thu 7/28/11 7:00 - 9:00 Pedestrians Observed during Study Period Thu 7/28/11 7:00 - 9:00 Pedestrians Observed during Study Period Thu 7/28/11 7:00 - 9:00 Pedestrians Observed during Study Period Thu 7/28/11 7:00 - 9:00 Pedestrians Observed during Study Period Thu 7/28/11 7:00 - 9:00 Pedestrians Observed during Study Period Thu 7/28/11 7:00 - 9:00 Pedestrians Observed during Study Period Thu 7/28/11 7:00 - 9:00 Pedestrians Observed during Study Period Thu 7/28/11 7:00 - 9:00 Pedestrians Observed during Study Period Thu 7/28/11 7:00 - 9:00 Pedestrians Observed during Study Period Thu 7/28/11 7:00 - 9:00 Pedestrians Observed during Study Period Thu 7/28/11 7:00 - 9:00 Pedestrians Observed during Study Period Thu 7/28/11 7:00 - 9:00

Site Code Bicycle & Pedestrian Counts from Intersection Data	
1282 Orleans Rt 6A E-W @ Bakers Pond/Bay Ridge	
Date/Time of Study Thu 7/12/12 16:00 - 17:30 Bicycles Observed during Study Period 6 Pedestrians Observed during Study Period 0 Estimated bikes/day 40 Pedestrians/day Dedestrians/day	
Orleans Main St N-S @ Old Colony Way & sitedrive	
Date/Time of Study Tue 7/26/16 16:00 - 17:30 Bicycles Observed during Study Period 117 Pedestrians Observed during Study Period 105 Estimated bikes/day Fedestrians/day Pedestrians/day Tue 7/26/16	
3846 Orleans Rt 6A E-W @ Cove Rd	
Date/Time of Study Tue 7/26/16 16:00 - 17:30 Bicycles Observed during Study Period Pedestrians Observed during Study Period 11 Estimated bikes/day 60 Fedestrians/day 73	
3728 Orleans Rt 6A E-W @ Brewster Cross Rd	
Date/Time of Study Wed 7/27/16 16:00 - 17:30 Bicycles Observed during Study Period 25 Pedestrians Observed during Study Period 13 Estimated bikes/day 167 pedestrians/day 87	
Orleans Main St N-S @ Brewster Cross Rd	
Date/Time of Study Wed 7/27/16 16:00 - 17:30 Bicycles Observed during Study Period 30 Pedestrians Observed during Study Period 60 Estimated bikes/day 200 Pedestrians/day	
Orleans Rt 6A E-W @ Main St	
Date/Time of Study Thu 7/28/16 16:00 - 17:30 Bicycles Observed during Study Period 17 Pedestrians Observed during Study Period 17 Pedestrians Observed during Study Period 147 Estimated bikes/day 113 Estimated pedestrians/day 180 Pedestrians/day	
Orleans Rt 6A/Rt 28 N-S @ Old County Rd/Cranberry Cove	
Date/Time of Study Thu 8/17/17 16:00 - 17:30 Bicycles Observed during Study Period 10 Pedestrians Observed during Study Period 4 bikes/day Estimated bikes/day 67 Estimated pedestrians/day	
Orleans Main St E-W @ Tonset Rd	
Date/Time of Study Mon 7/22/19 7:00 - 9:00 Bicycles Observed during Study Period 31 Pedestrians Observed during Study Period 6 Estimated bikes/day Estimated bikes/day pedestrians/day 155 Pedestrians/day	
Orleans Main St @ Meetinghouse Rd	
Date/Time of Study Mon 7/22/19 14:00 - 17:00 Bicycles Observed during Study Period	
Orleans West St @ Old Colony Wy	
Date/Time of Study Mon 7/22/19 14:00 - 17:00 Bicycles Observed during Study Period 44 Pedestrians Observed during Study Period 1 Estimated bikes/day 147 Estimated bikes/day 147 pedestrians/day 3	
Orleans Old Colony Wy @ Marketplace Driveway	
Date/Time of Study Mon 7/22/19 14:00 - 17:00 Bicycles Observed during Study Period Pedestrians Observed during Study Period 16 Estimated bikes/day 7 pedestrians/day 53	

Site Code Bicycle & Pedestrian Counts from Intersection Data	
Orleans Main St N-S @ Old Colony Way & sitedrive	
Date/Time of Study Tue 7/23/19 14:00 - 17:00 Bicycles Observed during Study Period 138 Pedestrians Observed during Study Period 747 Estimated bikes/day 460 Pedestrians/day	<u>)</u>
Orleans Main St N-S @ Old Colony Way & sitedrive	
Date/Time of Study Wed 7/24/19 7:00 - 9:00 Bicycles Observed during Study Period 47 Pedestrians Observed during Study Period 82 Estimated bikes/day 235 Estimated bikes/day 235 Pedestrians/day	
Orleans Main St E-W @ Tonset Rd	
Date/Time of Study Wed 7/24/19 14:00 - 17:00 Bicycles Observed during Study Period	
Orleans Main St @ Great Oak Rd	
Date/Time of Study Wed 7/24/19 14:00 - 17:00 Bicycles Observed during Study Period To Pedestrians Observed Dikes/day]
3128 Orleans Main St @ Meetinghouse Rd	
Date/Time of Study Wed 7/24/19 7:00 - 9:00 Bicycles Observed during Study Period 13 Pedestrians Observed during Study Period 6 Estimated bikes/day 65 pedestrians/day 30	
Orleans Old Colony Wy @ Marketplace Driveway	
Date/Time of Study Wed 7/24/19 7:00 - 9:00 Bicycles Observed during Study Period 0 Pedestrians Observed during Study Period 12 Estimated bikes/day 0 pedestrians/day 60	
Orleans Main St @ Great Oak Rd	
Date/Time of Study Thu 7/25/19 7:00 - 9:00 Bicycles Observed during Study Period 18 Pedestrians Observed during Study Period 28 Estimated bikes/day 90 Estimated bikes/day 90 pedestrians/day	
Orleans West St @ Old Colony Wy	
Date/Time of Study Thu 7/25/19 7:00 - 9:00 Bicycles Observed during Study Period 27 Pedestrians Observed during Study Period 9 Estimated bikes/day 135 Estimated bikes/day pedestrians/day	
Orleans Rt 6A/Rt 28 N-S @ Canal Rd (N.E. end)	
Date/Time of Study Thu 7/25/19 16:00 - 18:00 Bicycles Observed during Study Period 13 Pedestrians Observed during Study Period 13 Estimated bikes/day 65 Estimated pedestrians/day 65	
Orleans Rt 6A/Rt 28 N-S @ Canal Rd (N.E. end)	
Date/Time of Study Tue 8/10/21 16:00 - 18:00 Bicycles Observed during Study Period 6 Pedestrians Observed during Study Period 5 Estimated bikes/day 5 Pedestrians/day 25	
Provincetown Rt 6 E-W @ Conwell /Race Point Rd	
Date/Time of Study Thu 7/16/09 16:00 - 17:30 Bicycles Observed during Study Period 59 Pedestrians Observed during Study Period 26 Estimated bikes/day 393 Estimated bikes/day pedestrians/day	

Bicycle & Pedestrian Counts from Intersection Data Site Code Rt 6 E-W @ Shank Painter Rd Provincetown 2261 Date/Time of Study **Estimated** Bicycles Observed **Fstimated** Pedestrians Observed 20 16 Wed 8/26/09 16:00 - 17:30 during Study Period bikes/day pedestrians/day during Study Period Provincetown Bradford St (Rt 6A) E-W @ Johnson St 3821 Date/Time of Study **Estimated** Bicycles Observed Pedestrians Observed Estimated 118 **182** 1180 1820 bikes/day Wed 7/14/10 16:00 - 17:00 during Study Period during Study Period pedestrians/day 3822 Provincetown Railroad Ave E-W @ Johnson St Date/Time of Study Estimated **Estimated** Bicycles Observed Pedestrians Observed 29 **232** 136 bikes/day pedestrians/day 16:00 - 17:15 Wed 7/14/10 during Study Period during Study Period Provincetown Rt 6 E-W @ Shank Painter Rd 2261 Date/Time of Study Pedestrians Observed **Estimated** Bicycles Observed Estimated 9 167 60 Tue 8/3/10 16:00 - 17:30 during Study Period during Study Period bikes/day pedestrians/day Provincetown Rt 6A (Bradford St) E-W @ Shank Painter Rd 3843 Date/Time of Study **Estimated Estimated** Bicycles Observed Pedestrians Observed 169 178 1127 1187 16:00 - 17:30 bikes/day pedestrians/day Tue 8/3/10 during Study Period during Study Period 3844 Provincetown Shank Painter Rd N-S @ Jerome Smith Rd Date/Time of Study Estimated **Estimated** Bicycles Observed Pedestrians Observed 39 **23** 260 **153** Tue 8/3/10 16:00 - 17:30 bikes/day pedestrians/day during Study Period during Study Period Provincetown 3845 (a) Court St Shank Painter Rd N-S Date/Time of Study Bicycles Observed Pedestrians Observed **Estimated** Estimated **720** 108 687 Tue 8/3/10 16:00 - 17:30 during Study Period bikes/day pedestrians/day during Study Period Provincetown 2260 @ Conwell /Race Point Rd Rt 6 E-W Date/Time of Study Bicycles Observed Pedestrians Observed Estimated Estimated 8 **53** 180 16:00 - 17:30 bikes/day Wed 7/18/12 pedestrians/day during Study Period during Study Period 1249 Provincetown Bradford St E-W Standish Av Date/Time of Study Estimated **Estimated** Bicycles Observed Pedestrians Observed 162 1007 **5035** 810 bikes/day Thu 8/13/15 11:00 - 13:00 pedestrians/day during Study Period during Study Period Provincetown 2261 Shank Painter Rd Rt 6 E-W Date/Time of Study Bicycles Observed **Estimated** Pedestrians Observed Estimated 10 Wed 8/19/15 11:00 - 13:00 during Study Period during Study Period bikes/day pedestrians/day Provincetown Bradford St E-W @ Standish Av 1249 Date/Time of Study **Estimated** Bicycles Observed Pedestrians Observed Estimated 288 893 1440 4465 Wed 8/7/19 11:00 - 13:00 during Study Period bikes/day pedestrians/day during Study Period

Site Code Bicycle & Pedestrian Counts from	Intersection Data
Provincetown Bradford St E-W @ S	tandish Av
Date/Time of Study Wed 8/7/19 16:00 - 18:00 Bicycles Observed during Study Period 223 Pedestrians Observed during Study Period 1159	Estimated bikes/day 1115 Estimated pedestrians/day 5795
Provincetown Bradford St E-W @ R	iley's Parking Lot
Date/Time of Study Wed 8/7/19 11:00 - 13:00 Bicycles Observed during Study Period 248 Pedestrians Observed during Study Period 533	Estimated bikes/day 1240 Estimated pedestrians/day 2665
Provincetown Bradford St E-W @ R	iley's Parking Lot
Date/Time of Study Wed 8/7/19 16:00 - 18:00 Bicycles Observed during Study Period 193 Pedestrians Observed during Study Period 549	Estimated bikes/day 965 Estimated pedestrians/day 2745
Provincetown Bradford St E-W @ R	yder St
Date/Time of Study Wed 8/7/19 9:30 - 11:00 Bicycles Observed during Study Period 148 Pedestrians Observed during Study Period 168	Estimated bikes/day 987 Estimated pedestrians/day 1120
Provincetown Bradford St E-W @ R	yder St
Date/Time of Study Wed 8/7/19 14:00 - 15:30 Bicycles Observed during Study Period 208 Pedestrians Observed during Study Period 306	Estimated bikes/day 1387 Estimated pedestrians/day 2040
Provincetown Commercial St E-W @ S	tandish St/Lopes Sq
Date/Time of Study Wed 8/7/19 9:30 - 11:00 Bicycles Observed during Study Period 324 Pedestrians Observed during Study Period	Estimated bikes/day 2160 Estimated pedestrians/day 7667
Provincetown Commercial St E-W @ S	tandish St/Lopes Sq
Date/Time of Study Wed 8/7/19 14:00 - 15:30 Bicycles Observed during Study Period 258 Pedestrians Observed during Study Period 3024	Estimated bikes/day 1720 Estimated pedestrians/day 20160
Provincetown MacMillan Pier/Lopes Sq N-S @ R	yder St Ext
Date/Time of Study Wed 8/7/19 9:30 - 11:00 Bicycles Observed during Study Period Pedestrians Observed during Study Period 1099	Estimated bikes/day 0 Estimated pedestrians/day 7327
Provincetown MacMillan Pier/Lopes Sq N-S @ R	yder St Ext
Date/Time of Study Wed 8/7/19 14:00 - 15:30 Bicycles Observed during Study Period Pedestrians Observed during Study Period	Estimated bikes/day 0 Estimated pedestrians/day 14160
Provincetown Ryder St Ext E-W @ P	arking Lot/Ryder St Ext
Date/Time of Study Wed 8/7/19 9:30 - 11:00 Bicycles Observed during Study Period 67 Pedestrians Observed during Study Period 321	Estimated bikes/day 447 Estimated pedestrians/day 2140
Provincetown Ryder St Ext E-W @ P	arking Lot/Ryder St Ext
Date/Time of Study Wed 8/7/19 14:00 - 15:30 Bicycles Observed during Study Period 51 Pedestrians Observed during Study Period	Estimated bikes/day 340 Estimated pedestrians/day 2427

Site Code Bicycle & Pedestrian Counts from Intersection Data
Provincetown Commerical St E-W @ Ryder St
Date/Time of Study Wed 8/7/19 9:30 - 11:00 Bicycles Observed during Study Period Pedestrians Observed during Study Period Pedestrians Observed during Study Period Estimated bikes/day pedestrians/day Divided Pedestrians Observed Divided Period Divided Pedestrians Observed Divided Period Divided Pedestrians Observed Divided Period Divided Pedestrians Observed Divided Divided Pedestrians Observed Divided Di
Provincetown Commerical St E-W @ Ryder St
Date/Time of Study Wed 8/7/19 14:00 - 15:30 Bicycles Observed during Study Period Pedestrians Observed during Study Period Pedestrians Observed during Study Period Estimated bikes/day 1333
2776 Sandwich Cotuit Rd N-S @ South Sandwich / Harlow Rd
Tue 6/9/09 16:00 - 17:30 Bicycles Observed during Study Period U Pedestrians Observed during Study Period U Pedestrians Observed during Study Period U Bicycles Observed during Study Period U Pedestrians Observed bikes/day U Bicycles Observed during Study Period U D D D D D D D D D D D D D
2776 Sandwich Cotuit Rd N-S @ South Sandwich / Harlow Rd
Date/Time of Study Thu 6/11/09 7:00 - 9:00 Bicycles Observed during Study Period Output Dedestrians Observed during Study Period 1 Estimated bikes/day Dedestrians/day Fedestrians Observed during Study Period Dedestrians/day Dedestrians Observed bikes/day Dedestrians/day Dedestrians Observed during Study Period
2614 Sandwich Rt 130 N-S @ Quaker Meetinghouse Rd
Date/Time of Study Mon 6/24/13 14:00 - 16:00 Bicycles Observed during Study Period 1 Pedestrians Observed during Study Period 37 Estimated bikes/day 5 pedestrians/day 185
2614 Sandwich Rt 130 N-S @ Quaker Meetinghouse Rd
Date/Time of Study Wed 6/26/13 7:00 - 9:00 Bicycles Observed during Study Period 4 Pedestrians Observed during Study Period 10 Estimated bikes/day 20 Estimated bikes/day 20 pedestrians/day
1265 Sandwich Rt 130 N-S @ Jan Sebastian Way
Date/Time of Study Wed 4/9/14 8:00 - 9:00 Bicycles Observed during Study Period O Pedestrians Observed during Study Period O Estimated bikes/day O Pedestrians/day
1265 Sandwich Rt 130 N-S @ Jan Sebastian Way
Date/Time of Study Wed 7/9/14 16:00 - 17:30 Bicycles Observed during Study Period O Pedestrians Observed during Study Period O Estimated bikes/day O Pedestrians/day
2594 Sandwich Quaker Meetinghouse Rd N-S @ Cotuit Rd
Date/Time of Study Thu 8/6/15 7:30 - 9:00 Bicycles Observed during Study Period Thu 8/6/15 7:30 - 9:00 Bicycles Observed during Study Period Thu 8/6/15 7:30 - 9:00 Bicycles Observed during Study Period Thu 8/6/15 7:30 - 9:00 Bicycles Observed during Study Period Thu 8/6/15 7:30 - 9:00 Dedestrians Observed bikes/day Dedestrians Observed during Study Period Thu 8/6/15 7:30 - 9:00
2594 Sandwich Quaker Meetinghouse Rd N-S @ Cotuit Rd
Date/Time of Study Thu 8/6/15 16:00 - 17:30 Bicycles Observed during Study Period 1 Pedestrians Observed during Study Period 6 Estimated bikes/day 7 Pedestrians/day 40
1235 Sandwich Rt 130 N-S @ Service Rd
Date/Time of Study Tue 6/14/16 16:00 - 17:30 Bicycles Observed during Study Period 1 Pedestrians Observed during Study Period 0 bikes/day 7 Fedestrians/day 0

Site Code Bicycle & Pedestrian Counts from Intersection Data
Sandwich Quaker Meetinghouse Rd N-S @ Rt 6 Ramp EB
Date/Time of Study Tue 6/14/16 16:00 - 17:30 Bicycles Observed during Study Period
3094 Sandwich Quaker Meetinghouse Rd N-S @ Service Rd
Date/Time of Study Thu 6/16/16 16:00 - 17:30 Bicycles Observed during Study Period 0 Pedestrians Observed during Study Period 3 Estimated bikes/day 0 Pedestrians/day 20
3096 Sandwich Chase Rd N-S @ Service Rd
Date/Time of Study Thu 6/16/16 16:00 - 17:30 Bicycles Observed during Study Period 12 Pedestrians Observed during Study Period 0 bikes/day Estimated bikes/day 80 Estimated pedestrians/day 0
3095 Sandwich Chase Rd N-S @ Rt 6 EB Ramps
Date/Time of Study Mon 8/15/16 16:00 - 17:30 Bicycles Observed during Study Period
3095 Sandwich Chase Rd N-S @ Rt 6 EB Ramps
Date/Time of Study Sat 5/20/17 11:00 - 14:00 Bicycles Observed during Study Period 4 Pedestrians Observed during Study Period 0 bikes/day 13 Estimated bikes/day 13 pedestrians/day 0
3096 Sandwich Chase Rd N-S @ Service Rd
Date/Time of Study Sat 5/20/17 11:00 - 14:00 Bicycles Observed during Study Period 14 Pedestrians Observed during Study Period 0 Estimated bikes/day 47 pedestrians/day 0
3096 Sandwich Chase Rd N-S @ Service Rd
Date/Time of Study Tue 5/23/17 7:00 - 9:00 Bicycles Observed during Study Period 1 Pedestrians Observed during Study Period 1 Pedestrians Observed during Study Period 5 Estimated bikes/day 5 pedestrians/day
3096 Sandwich Chase Rd N-S @ Service Rd
Date/Time of Study Tue 5/23/17 16:00 - 18:00 Bicycles Observed during Study Period
1235 Sandwich Rt 130 N-S @ Service Rd
Date/Time of Study Wed 5/24/17 16:00 - 18:00 Bicycles Observed during Study Period 1 Pedestrians Observed during Study Period 1 Estimated bikes/day 5 pedestrians/day
3095 Sandwich Chase Rd N-S @ Rt 6 EB Ramps
Date/Time of Study Wed 5/24/17 7:00 - 9:00 Bicycles Observed during Study Period 0 Pedestrians Observed during Study Period 0 Estimated bikes/day 0 pedestrians/day 0
3751 Sandwich Rt 6 EB Ramp E-W @ Rt 130
Date/Time of Study Wed 5/24/17 7:00 - 9:00 Bicycles Observed during Study Period 0 Pedestrians Observed during Study Period 0 Estimated bikes/day 0 pedestrians/day 0

Site Code Bicycle & Pedestrian Counts from Intersection Data
Sandwich Rt 6 EB Ramp E-W @ Rt 130
Date/Time of Study Wed 5/24/17 16:00 - 18:00 Bicycles Observed during Study Period 1 Pedestrians Observed during Study Period 2 Estimated bikes/day 5 Pedestrians/day 10
3094 Sandwich Quaker Meetinghouse Rd N-S @ Service Rd
Date/Time of Study Thu 5/25/17 7:00 - 9:00 Bicycles Observed during Study Period 1 Pedestrians Observed during Study Period 0 Estimated bikes/day 5 pedestrians/day
3094 Sandwich Quaker Meetinghouse Rd N-S @ Service Rd
Date/Time of Study Thu 5/25/17 16:00 - 18:00 Bicycles Observed during Study Period Pedestrians Observed during Study Period Defection of Study Pedestrians Observed during Study Period Defection of Study Defection of Study
1235 Sandwich Rt 130 N-S @ Service Rd
Date/Time of Study Wed 5/31/17 7:00 - 9:00 Bicycles Observed during Study Period 4 Pedestrians Observed during Study Period 0 Estimated bikes/day Pedestrians/day Estimated bikes/day
2501 Sandwich Quaker Meetinghouse Rd N-S @ Rt 6 Ramp EB
Date/Time of Study Wed 5/31/17 7:00 - 9:00 Bicycles Observed during Study Period 1 Pedestrians Observed during Study Period 0 Estimated bikes/day 5 pedestrians/day
2501 Sandwich Quaker Meetinghouse Rd N-S @ Rt 6 Ramp EB
Date/Time of Study Wed 5/31/17 16:00 - 18:00 Bicycles Observed during Study Period O Pedestrians Observed during Study Period O Estimated bikes/day O Pedestrians/day O D D D D D D D D D D D D D D D D D
3095 Sandwich Chase Rd N-S @ Rt 6 EB Ramps
Date/Time of Study Wed 5/31/17 16:00 - 18:00 Bicycles Observed during Study Period Pedestrians Observed during Study Period Dikes/day Estimated bikes/day pedestrians/day Divides Observed during Study Period Divides
1235 Sandwich Rt 130 N-S @ Service Rd
Date/Time of Study Sat 6/3/17 11:00 - 14:00 Bicycles Observed during Study Period
2501 Sandwich Quaker Meetinghouse Rd N-S @ Rt 6 Ramp EB
Date/Time of Study Sat 6/3/17 11:00 - 14:00 Bicycles Observed during Study Period 3 Pedestrians Observed during Study Period 2 Estimated bikes/day 10 Pedestrians/day 7
3094 Sandwich Quaker Meetinghouse Rd N-S @ Service Rd
Date/Time of Study Sat 6/3/17 11:00 - 14:00 Bicycles Observed during Study Period Pedestrians Observed during Study Period 2 Estimated bikes/day Pedestrians/day 7
3751 Sandwich Rt 6 EB Ramp E-W @ Rt 130
Date/Time of Study Sat 6/3/17 11:00 - 14:00 Bicycles Observed during Study Period Date/Time of Study Bicycles Observed during Study Period Date/Time of Study Bicycles Observed during Study Period Bicycles Observed during Study Period Bicycles Observed during Study Period Date/Time of Study Bicycles Observed during Study Period Date/Time of Study Bicycles Observed during Study Period Bicycles Observed during Study Period Date/Time of Study Bicycles Observed during Study Period Date/Time of Study Bicycles Observed during Study Period Bicycles

Site Code Bicycle & Pedestrian Counts from Intersection Data
Sandwich Quaker Meetinghouse Rd N-S @ Sandwich HS N driveway
Date/Time of Study Thu 1/3/19 6:45 - 7:45 Bicycles Observed during Study Period Pedestrians Observed during Study Period Dikes/day Estimated bikes/day Dikes/day
Sandwich Quaker Meetinghouse Rd N-S @ Sandwich HS N driveway
Date/Time of Study Thu 1/3/19 13:30 - 14:30 Bicycles Observed during Study Period O Pedestrians Observed during Study Period O Estimated bikes/day O Pedestrians/day
Sandwich Quaker Meetinghouse Rd @ Sandwich HS S driveway
Thu 1/3/19 6:45 - 7:45 Bicycles Observed during Study Period Pedestrians Observed during Study Period Defends Time of Study Pedestrians Observed during Study Period Defends Time of Study Pedestrians Observed during Study Period Defends Time of Study Defends Time of S
Sandwich Quaker Meetinghouse Rd @ Sandwich HS S driveway
Date/Time of Study Thu 1/3/19 13:30 - 14:30 Bicycles Observed during Study Period Output Pedestrians Observed during Study Period 2 Estimated bikes/day Divide Estimated bikes/day
2614 Sandwich Rt 130 N-S @ Quaker Meetinghouse Rd
Date/Time of Study Thu 6/20/19 7:00 - 9:00 Bicycles Observed during Study Period 0 Pedestrians Observed during Study Period 3 Estimated bikes/day 0 Pedestrians/day 15
2614 Sandwich Rt 130 N-S @ Quaker Meetinghouse Rd
Thu 6/20/19 16:00 - 18:00 Bicycles Observed during Study Period 10 Pedestrians Observed during Study Period 2 Estimated bikes/day 50 Fedestrians/day 10 10
2594 Sandwich Quaker Meetinghouse Rd N-S @ Cotuit Rd
Date/Time of Study Thu 7/11/19 7:00 - 9:00 Bicycles Observed during Study Period Pedestrians Observed during Study Period Defection of Study Bicycles Observed during Study Period Defection of Study Pedestrians Observed during Study Period Defection of Study Bicycles Observed during Study Period Defection of Study Pedestrians Observed during Study Period Defection of Study Defection of Study Pedestrians Observed during Study Period Thu 7/11/19 7:00 - 9:00 Defection of Study Defection o
2594 Sandwich Quaker Meetinghouse Rd N-S @ Cotuit Rd
Date/Time of Study Thu 7/11/19 16:00 - 18:00 Bicycles Observed during Study Period 8 Pedestrians Observed during Study Period 8 Estimated bikes/day 40 Estimated pedestrians/day
Route 6 N-S @ Truro Central Driveway
Date/Time of Study Thu 6/11/09 7:00 - 9:00 Bicycles Observed during Study Period Pedestrians Observed during Study Period 14 Estimated bikes/day 10 Pedestrians/day
Route 6 N-S @ Truro Central Driveway
Date/Time of Study Thu 6/11/09 14:00 - 15:30 Bicycles Observed during Study Period 8 Pedestrians Observed during Study Period 11 Estimated bikes/day 53 Estimated bikes/day 53 Pedestrians/day 73
3102 Truro Rt 6 N-S @ South Hollow Rd
Date/Time of Study Sat 7/29/17 12:15 - 14:15 Bicycles Observed during Study Period 5 Pedestrians Observed during Study Period 6 Dividing Study Period 6 Dividing Study Period 7 Dividing Study Period 8 Dividing Study Period 9 Dividing Study Period 10 Dividing Study Period 10

Site Code Bicycle & Pedestrian Counts from Intersection Data	
Truro Rt 6 N-S @ South Hollow Rd	
Date/Time of Study Wed 8/16/17 10:00 - 14:00 Bicycles Observed during Study Period 13 Pedestrians Observed during Study Period 3 Estimated bikes/day 33 Estimated bikes/day Pedestrians/day]
Rt 6 N-S @ Standish Way	
Date/Time of Study Wed 8/1/18 16:00 - 18:00 Bicycles Observed during Study Period 6 Pedestrians Observed during Study Period 0 Estimated bikes/day 30 pedestrians/day	
Rt 6 N-S @ Head of the Meadow Rd	
Date/Time of Study Tue 8/28/18 16:00 - 18:00 Bicycles Observed during Study Period Pedestrians Observed during Study Period Dikes/day Estimated bikes/day Dedestrians/day]
3850 Wellfleet Rt 6 N-S @ Cove Rd	
Date/Time of Study Thu 10/27/11 16:00 - 17:30 Bicycles Observed during Study Period 0 Pedestrians Observed during Study Period 0 Fedestrians Observed bikes/day 0 Pedestrians/day]
2297 Wellfleet Rt 6 N-S @ Lecount Hollow Rd/driveway	
Date/Time of Study Mon 10/31/11 16:00 - 17:30 Bicycles Observed during Study Period 3 Pedestrians Observed during Study Period 1 Estimated bikes/day 20 pedestrians/day 7	
2292 Wellfleet Rt 6 N-S @ Main St	
Date/Time of Study Tue 12/6/11 16:00 - 17:30 Bicycles Observed during Study Period 4 Pedestrians Observed during Study Period 0 bikes/day Estimated bikes/day 27 pedestrians/day	
2297 Wellfleet Rt 6 N-S @ Lecount Hollow Rd/driveway	
Date/Time of Study Tue 6/19/12 16:00 - 17:30 Bicycles Observed during Study Period 15 Pedestrians Observed during Study Period 1 Estimated bikes/day 100 Estimated pedestrians/day 7]
Wellfleet LeCount Hollow Rd E-W @ Old State Hwy	
Date/Time of Study Tue 6/19/12 16:00 - 17:30 Bicycles Observed during Study Period 15 Pedestrians Observed during Study Period 2 Estimated bikes/day 100 pedestrians/day 13]
2292 Wellfleet Rt 6 N-S @ Main St	
Date/Time of Study Thu 6/21/12 16:00 - 17:30 Bicycles Observed during Study Period 7 Pedestrians Observed during Study Period 4 Estimated bikes/day 47 pedestrians/day 27]
3850 Wellfleet Rt 6 N-S @ Cove Rd	
Date/Time of Study Thu 6/21/12 16:00 - 17:30 Bicycles Observed during Study Period 6 Pedestrians Observed during Study Period 5 Estimated bikes/day 40 Fedestrians/day Pedestrians/day]
2292 Wellfleet Rt 6 N-S @ Main St	
Date/Time of Study Thu 7/31/14 7:00 - 9:00 Bicycles Observed during Study Period 32 Pedestrians Observed during Study Period 9 Estimated bikes/day 160 pedestrians/day 45]

Site Code Bicycle	& Pedestrian	Counts from	Intersection Data
3865 Wellfleet		Main St E-W @ E	Commercial St
Date/Time of Study Thu 8/14/14 15:00 - 18:00	Bicycles Observed during Study Period 77	Pedestrians Observed during Study Period	Estimated bikes/day 257 Estimated pedestrians/day 30
3865 Wellfleet		Main St E-W @ E	Commercial St
Date/Time of Study Tue 8/26/14 07:00 - 09:00	Bicycles Observed during Study Period 35	Pedestrians Observed during Study Period 6	Estimated bikes/day 175 Estimated pedestrians/day 30
1261 Wellfleet		Rt 6 N-S @ V	Vellfleet Drive-In
Date/Time of Study Tue 7/14/15 07:30 - 09:00	Bicycles Observed during Study Period	Pedestrians Observed during Study Period	Estimated bikes/day 7 pedestrians/day 0
1261 Wellfleet		Rt 6 N-S @ V	Vellfleet Drive-In
Date/Time of Study Mon 7/20/15 16:00 - 17:30	Bicycles Observed during Study Period 2	Pedestrians Observed during Study Period	Estimated bikes/day 13 Estimated pedestrians/day 0
2292 Wellfleet		Rt 6 N-S @ N	Main St
Date/Time of Study Mon 8/31/15 16:00 - 18:00	Bicycles Observed during Study Period	Pedestrians Observed during Study Period	Estimated bikes/day 50 Estimated pedestrians/day 5
3879 Wellfleet		Rt 6 @ 0	Cahoon Hollow Rd/Pine Point Rd
Date/Time of Study Mon 8/31/15 16:00 - 18:00	Bicycles Observed during Study Period 22	Pedestrians Observed during Study Period 3	Estimated bikes/day 110 Estimated pedestrians/day 15
3879 Wellfleet		Rt 6 @ 0	Cahoon Hollow Rd/Pine Point Rd
Date/Time of Study Thu 9/3/15 07:00 - 09:00	Bicycles Observed during Study Period 22	Pedestrians Observed during Study Period 15	Estimated bikes/day 110 Estimated pedestrians/day 75
wellfleet		Rt 6 N-S @ N	lain St
Date/Time of Study Tue 9/26/17 16:00 - 18:00	Bicycles Observed during Study Period 7	Pedestrians Observed during Study Period	Estimated bikes/day
3879 Wellfleet		Rt 6 @ 0	Cahoon Hollow Rd/Pine Point Rd
Date/Time of Study Wed 9/27/17	Bicycles Observed during Study Period	Pedestrians Observed during Study Period	Estimated bikes/day 20 Estimated pedestrians/day 5
3768 Yarmoutl	า	Willow St N-S @ C	Camp St
Date/Time of Study Sat 7/25/09 11:00 - 13:00	Bicycles Observed during Study Period	Pedestrians Observed during Study Period 2	Estimated bikes/day 15 Estimated pedestrians/day 10
3768 Yarmouth	า	Willow St N-S @ C	Camp St
Date/Time of Study Tue 7/28/09 7:00 - 9:00	Bicycles Observed during Study Period	Pedestrians Observed during Study Period	Estimated bikes/day 5 Estimated pedestrians/day 0

Site Code Bicycle & Pedestrian Counts from Intersection Data	
Yarmouth Willow St N-S @ Camp St	
Date/Time of Study Tue 7/28/09 16:00 - 17:30 Bicycles Observed during Study Period 0 Pedestrians Observed during Study Period 2 Estimated bikes/day 0 pedestrians/day 13	
2832 Yarmouth Rt 28 E-W @ Camp St	
Tue 9/29/09 16:00 - 17:00 Bicycles Observed during Study Period 9 Pedestrians Observed during Study Period 12 Estimated bikes/day 90 Fedestrians/day 120	
Yarmouth Rt 28 E-W @ N Main St / Old Main St	
Date/Time of Study Wed 8/11/10 7:00 - 9:00 Bicycles Observed during Study Period 30 Pedestrians Observed during Study Period 44 Estimated bikes/day 150 Estimated bikes/day 150 Pedestrians/day	<u> </u>
Yarmouth Rt 28 E-W @ N Main St / Old Main St	
Date/Time of Study Tue 8/17/10 16:00 - 17:30 Bicycles Observed during Study Period 18 Pedestrians Observed during Study Period 16 Italian Pedestrians Observed during Study Period 16 Italian Pedestrians Observed bikes/day 120 Estimated bikes/day 120 Italian Pedestrians/day 107	
3766 Yarmouth Rt 6 EB Ramp E-W @ Station Ave	
Date/Time of Study Mon 9/12/11 16:00 - 17:30 Bicycles Observed during Study Period 4 Pedestrians Observed during Study Period 0 Estimated bikes/day 27 Estimated pedestrians/day 0]
Yarmouth Rt 6 WB Ramp E-W @ Station Ave	
Mon 9/12/11 16:00 - 17:30 Bicycles Observed during Study Period 4 Pedestrians Observed during Study Period 0 bikes/day Estimated bikes/day 27 pedestrians/day 0]
2896 Yarmouth Rt 28 E-W @ Seaview Av	
Tue 7/9/13 14:00 - 18:00 Bicycles Observed during Study Period 88 Pedestrians Observed during Study Period 26 Estimated bikes/day 220 Estimated pedestrians/day 65]
Rt 28 E-W @ Pirates Cove Golf Parking Lot	
Date/Time of Study Tue 7/9/13 14:00 - 18:00 Bicycles Observed during Study Period 88 Pedestrians Observed during Study Period 43 Estimated bikes/day 220 Estimated bikes/day 220 pedestrians/day	
2905 Yarmouth Rt 28 E-W @ Winslow Gray Rd	
Date/Time of Study Thu 7/11/13 16:00 - 18:00 Bicycles Observed during Study Period 20 Pedestrians Observed during Study Period 18 Estimated bikes/day 100 Pedestrians/day 90	
2907 Yarmouth Rt 28 E-W @ South Sea Av	
Date/Time of Study Thu 7/11/13 16:00 - 18:00 Bicycles Observed during Study Period 24 Pedestrians Observed during Study Period 24 Pedestrians Observed during Study Period 24 Date/Time of Study Pedestrians Observed bikes/day Date/Time of Study Date/Time of Stud	
2820 Yarmouth Rt 28 E-W @ Forest Rd	
Date/Time of Study Tue 7/16/13 16:00 - 18:00 Bicycles Observed during Study Period 17 Pedestrians Observed during Study Period 15 Estimated bikes/day 85 Pedestrians/day 75	

Site Code Bicycle & Pedestrian Counts from Intersection Data
2856 Yarmouth Rt 28 E-W @ Long Pond Dr
Date/Time of Study Tue 7/16/13 16:00 - 18:00 Bicycles Observed during Study Period 11 Pedestrians Observed during Study Period 6 Estimated bikes/day Estimated bikes/day Foundation of Study Date/Time of Study Date/Time of Study Bicycles Observed during Study Period 11 Pedestrians Observed during Study Period 13 Date/Time of Study Date/Time of Study Date/Time of Study Date/Time of Study Bicycles Observed during Study Period Date/Time of Study Date
2904 Yarmouth Rt 28 E-W @ West Yarmouth Rd
Date/Time of Study Thu 7/18/13 14:00 - 18:00 Bicycles Observed during Study Period 69 Pedestrians Observed during Study Period 87 Estimated bikes/day Pedestrians/day Pedestrians/day
3856 Yarmouth Route 28 E-W @ Willow St
Date/Time of Study Thu 7/18/13 14:00 - 18:00 Bicycles Observed during Study Period 60 Pedestrians Observed during Study Period 62 Estimated bikes/day pedestrians/day 150 Estimated bikes/day
2907 Yarmouth Rt 28 E-W @ South Sea Av
Date/Time of Study Thu 6/30/16 16:00 - 17:30 Bicycles Observed during Study Period 52 Pedestrians Observed during Study Period 19 Estimated bikes/day 347 Estimated bikes/day 127
2837 Yarmouth Rt 28 E-W @ Town Brook Rd
Date/Time of Study Tue 7/19/16 16:00 - 17:30 Bicycles Observed during Study Period 12 Pedestrians Observed during Study Period 2 Estimated bikes/day B0 pedestrians/day 13
Yarmouth Rt 28 E-W @ N Main St / Old Main St
Date/Time of Study Wed 8/24/16 16:00 - 17:30 Bicycles Observed during Study Period 19 Pedestrians Observed during Study Period 7 Estimated bikes/day 127 pedestrians/day 47
2905 Yarmouth Rt 28 E-W @ Winslow Gray Rd
Date/Time of Study Wed 8/31/16 16:00 - 17:30 Bicycles Observed during Study Period Pedestrians Observed during Study Period Estimated bikes/day Bicycles Observed during Study Period Dedestrians Observed bikes/day Bicycles Observed during Study Period Dedestrians Observed bikes/day
2779 Yarmouth Winslow Gray N-S @ Forest Rd
Date/Time of Study Bicycles Observed during Study Period
2773 Yarmouth Rt 28 E-W @ N Main St / Old Main St
Date/Time of Study Tue 8/1/17 16:00 - 17:30 Bicycles Observed during Study Period 26 Pedestrians Observed during Study Period 5 Estimated bikes/day pedestrians/day pedestrians/day
2566 Yarmouth Rt 6A E-W @ Union St /Old Church St.
Date/Time of Study Tue 8/8/17 16:00 - 17:30 Bicycles Observed during Study Period O Pedestrians Observed during Study Period O Estimated bikes/day O Pedestrians/day
2578 Yarmouth Rt 6A E-W @ Willow St
Date/Time of Study Tue 8/8/17 16:00 - 17:30 Bicycles Observed during Study Period 5 Pedestrians Observed during Study Period 4 Estimated bikes/day 33 Estimated bikes/day pedestrians/day pedestrians/day
·

Site Code Bicycle & Pedestrian Counts from Intersection Data
Yarmouth Center St N-S @ Homers Dock Rd
Date/Time of Study Thu 7/19/18 7:00 - 19:00 Bicycles Observed during Study Period Thu 7/19/18 7:00 - 19:00 Bicycles Observed during Study Period 43 Estimated bikes/day Bicycles Observed during Study Period 43 Bicycles Observed during Study Period 43 Bicycles Observed during Study Period 54 Comparison of Study Co
Yarmouth Station Ave N-S @ Whites Path/Workshop Rd
Date/Time of Study Sat 7/21/18 11:00 - 14:00 Bicycles Observed during Study Period
Yarmouth Station Ave N-S @ Whites Path/Workshop Rd
Date/Time of Study Tue 7/31/18 7:00 - 9:00 Bicycles Observed during Study Period Output Dedestrians Observed during Study Period Output Dedestrians Observed during Study Period Output Dedestrians Observed bikes/day Dedestrians/day Dedestrians/day Dedestrians/day
Yarmouth Station Av N-S @ Long Pond Rd
Date/Time of Study Mon 9/10/18 13:30 - 15:00 Bicycles Observed during Study Period 1 Pedestrians Observed during Study Period 5 Estimated bikes/day 7 pedestrians/day 33
Station Av N-S @ DYR High School Entrance (N)
Date/Time of Study Tue 9/11/18 6:30 - 9:30 Bicycles Observed during Study Period Pedestrians Observed during Study Period 15 Estimated bikes/day 7 pedestrians/day 50
Station Av N-S @ DYR High School Entrance (N)
Date/Time of Study Tue 9/11/18 13:30 - 16:00 Bicycles Observed during Study Period Tue 9/11/18 13:30 - 16:00 Bicycles Observed during Study Period Tue 9/11/18 13:30 - 16:00 Bicycles Observed during Study Period Tue 9/11/18 13:30 - 16:00 Bicycles Observed during Study Period Tue 9/11/18 13:30 - 16:00 Bicycles Observed during Study Period Tue 9/11/18 13:30 - 16:00 Bicycles Observed during Study Period Tue 9/11/18 13:30 - 16:00
Station Av N-S @ Oliver St/DYR High School Entrance (S)
Date/Time of Study Tue 9/11/18 6:30 - 9:30 Bicycles Observed during Study Period 3 Pedestrians Observed during Study Period 11 Estimated bikes/day 10 pedestrians/day 37
3121 Yarmouth Station Av N-S @ Oliver St/DYR High School Entrance (S)
Date/Time of Study Tue 9/11/18 13:30 - 16:00 Bicycles Observed during Study Period Tue 9/11/18 13:30 - 16:00 Bicycles Observed during Study Period Tue 9/11/18 13:30 - 16:00 Bicycles Observed during Study Period Tue 9/11/18 13:30 - 16:00 Bicycles Observed during Study Period Tue 9/11/18 13:30 - 16:00 Bicycles Observed during Study Period Tue 9/11/18 13:30 - 16:00
Yarmouth Station Ave N-S @ Old Townhouse Rd
Date/Time of Study Wed 9/12/18 6:30 - 9:30 Bicycles Observed during Study Period 5 Pedestrians Observed during Study Period 6 Estimated bikes/day 17 Estimated bikes/day 17 pedestrians/day 20
2683 Yarmouth Station Ave N-S @ Old Townhouse Rd
Date/Time of Study Wed 9/12/18 13:30 - 16:00 Bicycles Observed during Study Period 2 Pedestrians Observed during Study Period 3 Estimated bikes/day 8 Estimated pedestrians/day 12
2704 Yarmouth Station Av N-S @ Lakefield Rd/Elementary School
Date/Time of Study Thu 9/13/18 6:30 - 9:30 Bicycles Observed during Study Period 5 Pedestrians Observed during Study Period 4 Estimated bikes/day 17 pedestrians/day 13

Site Code Bicycle & Pedestrian Counts from Intersection Data	
2704 Yarmouth Station Av N-S @ Lakefield Rd/Elementary School	
Date/Time of Study Thu 9/13/18 13:30 - 16:00 Bicycles Observed during Study Period 3 Pedestrians Observed during Study Period 18 Estimated bikes/day 12 Estimated bikes/day 12 Pedestrians/day]
Yarmouth Station Av N-S @ Regional Av/Studley Rd	
Date/Time of Study Thu 9/13/18 6:30 - 7:30 Bicycles Observed during Study Period 0 Pedestrians Observed during Study Period 1 Estimated bikes/day 0 pedestrians/day 10]
Yarmouth Station Av N-S @ Long Pond Rd	
Date/Time of Study Fri 9/14/18 6:30 - 9:30 Bicycles Observed during Study Period 4 Pedestrians Observed during Study Period 3 Estimated bikes/day 13 Pedestrians/day]
Yarmouth Station Av N-S @ Regional Av/Studley Rd	
Date/Time of Study Mon 9/24/18 7:30 - 9:00 Bicycles Observed during Study Period 2 Pedestrians Observed during Study Period 0 Estimated bikes/day 13 Estimated bikes/day 0]
Yarmouth Station Av N-S @ Long Pond Rd	
Date/Time of Study Tue 9/25/18 15:00 - 16:00 Bicycles Observed during Study Period Pedestrians Observed during Study Period D Estimated bikes/day D D D D D D D D D D D D D]
Yarmouth Station Ave N-S @ Whites Path/Workshop Rd	
Date/Time of Study Wed 9/26/18 16:00 - 18:00 Bicycles Observed during Study Period Pedestrians Observed during Study Period Bicycles Observed during Study Period Dikes/day Estimated bikes/day pedestrians/day]
Yarmouth Station Av N-S @ Regional Av/Studley Rd	
Date/Time of Study Wed 10/3/18 13:30 - 16:00 Bicycles Observed during Study Period 5 Pedestrians Observed during Study Period 20 Estimated bikes/day 20 pedestrians/day 80]
2835 Yarmouth Rt 28 E-W @ E Main St (Hyannis)	
Date/Time of Study Wed 8/5/20 14:00 - 17:00 Bicycles Observed during Study Period 25 Pedestrians Observed during Study Period 2 Estimated bikes/day 83 Estimated pedestrians/day 7]
2835 Yarmouth Rt 28 E-W @ E Main St (Hyannis)	
Date/Time of Study Wed 8/19/20 7:00 - 9:00 Bicycles Observed during Study Period 16 Pedestrians Observed during Study Period 6 Estimated bikes/day 80 Estimated bikes/day 700 Pedestrians/day 700]
2566 Yarmouth Rt 6A E-W @ Union St /Old Church St.	
Date/Time of Study Tue 6/22/21 16:00 - 18:00 Bicycles Observed during Study Period 2 Pedestrians Observed during Study Period 4 Estimated bikes/day 10 Estimated bikes/day 10 Pedestrians/day 20]
2578 Yarmouth Rt 6A E-W @ Willow St	
Date/Time of Study Tue 6/22/21 16:00 - 18:00 Bicycles Observed during Study Period 2 Pedestrians Observed during Study Period 1 Estimated bikes/day 10 pedestrians/day 5]

Bicycle & Pedestrian Counts from Intersection Data Site Code Yarmouth Rt 6A N-S @ Railroad Ave 3721 Date/Time of Study Bicycles Observed Pedestrians Observed **Estimated** Estimated 5 0 Tue 6/22/21 16:00 - 18:00 during Study Period during Study Period bikes/day pedestrians/day Yarmouth Bayview St N-S @ CCH Employee Parking Lot 3145 Date/Time of Study Bicycles Observed Estimated Estimated Pedestrians Observed 9 **20 45** 14:00 - 16:00 bikes/day pedestrians/day Wed 6/23/21 during Study Period during Study Period