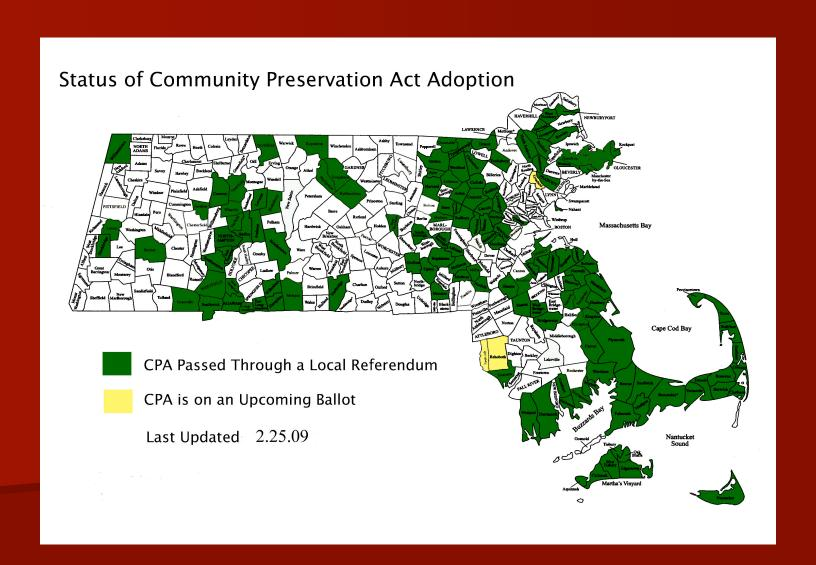
### **CPA Historic Preservation Projects**



### **Generating Proposals**

- CPC role is to review and facilitate, not generate
- Role of CPC Plan
  - Establish goals
    - Reflect goals of LCP
    - Reflect goals of constituent members/commissions, public
  - Establish priorities
    - Leverage funds
    - Geographic distribution
    - Serve multiple CPA goals
    - Involve resources of high visibility/significance
    - Flexibility to deal with emergencies
  - Establish effective application process
    - Time-line
    - Documentation of proposal
    - Documentation of historical significance
    - Documentation of costs
    - Public support
    - Flexibility for special circumstances
  - Educate the public

### Eligible Historic Preservation Projects

"...acquisition, preservation, rehabilitation and restoration of historic resources...."

CPA, Sec. 5(b)(2)

"Historic resources", a building, structure, vessel, real property, document or artifact that is listed or eligible for listing on the state register of historic places or has been determined by the local historic preservation commission to be significant in the history, archeology, architecture or culture of a city or town. CPA, Sec. 2


- Restoration and Rehabilitation
- Accessibility Improvements
- Acquisition
- Preservation Restrictions
- Community-Wide Survey Plan
- Surveying Historic Resources
- National Register of Historic Places
- Community-Wide Preservation Plans
- Individual Property Assessments and Plans
- Conservation of Documents
- Educational Programs

#### Restoration and Rehabilitation

Wide Range of Projects – Buildings, Structures, Objects, Exteriors, Interiors, Landscapes, Restoration or Replacement, Structural Stabilization, Utility/systems Upgrades

Must conform with Secretary of Interior Standards for Rehabilitation

Peabody



Provincetown



Lexington



Hingham



# Accessibility Improvements and Building Code Compliance



**Ashland** 

Cambridge



# **Individual Property Assessments/Plans**



Cambridge

Chatham



# Acquisition



Dunstable



Medway



#### Preservation Restrictions



Weston

Hingham



# **Surveying Historic Assets**

FORM B - BUILDING

MASSACHUSETTS HISTORICAL COMMISSION MASSACHUSETTS ARCHIVES BUILDING 220 MORRISSEY BOULEVARD BOSTON, MASSACHUSETTS 02125

MASS, HIST, COMM

Assessor's # USGS Quad Area(s) Form #

maps and atlases No style. Colonial Revival

Major Alterations (with dates)



Norwell

# Community-Wide Survey Plans

#### CARVER SURVEY PLAN 2008



CARVER HISTORICAL COMMISSION

Prepared by
Eric Dray and Gretchen Schuler
Preservation Consultants

#### CARVER SURVEY PLAN - STREET INDEX

INV #	MAP	BLK	LOT	ST#	STREET NAME	HISTORIC NAME	COMMON NAME or DESCRIPTIVE NOTES	STYLE/FORM	YEAR	FORN TYPE
149	119	8	0	186	Main St	Griffith, Aravesta House		Craftsman Bungalow	1927	В
251	89	1	0	191	Main St	Bump, Myrick House		No Style	ca.1890	В
253	119	1	0	238	Main St	Southworth, Thomas House	Maxim, Ellis House	Colonial Cape	ca.1765	В
134	GONE				Main St	Barrows, Lothrop Jr. House	Vaughan, James A. House DEMOLISHED	Greek Revival	1838	
135	GONE				Main St	Shurtleff, Benjamin Jr. Homestead	DEMOLISHED for Sportsman Club	Federal	1796	В
803	74	14	0		Main St	Carver Central Cemetery			ca.1824	E
900					Main St	Carver Soldiers and Sailors Monument			1910	С
	5	6	0	93	Mayflower Rd		Steep pitch	Cape	2nd Qtr 20th c	В
261	GONE				Mayflower Rd	Murdock, William - Thomas, Israel House	DEMOLISHED	No Style	1790	В
	75	17	0	5	Meadow St		Gable front on stone foundation	No Style	Late 19th	
	87	3	0	52	Meadow St			Colonial Cape	1740	В
	79	3	0	111	Meadow St		Juniper Farm	Gambrel	2nd Qtr 20th c	В
607	81	1	0	181	Meadow St	Pride of Carver Cranberry Packing Plant	Harju, Eino Screenhouse	No Style	ca.1946	В
608	81	1	0	181	Meadow St	Shaw, Atwood House	Doty, Sy House	Greek Revival Cape	1841	В
609	81	5	0	191	Meadow St	Shaw, Perez House		Federal Cape	ca.1830	В
	82	2	0	221	Meadow St			Dutch Colonial	2nd Qtr 20th c.	В
	86	4	5	239	Meadow St			Greek Revival	Late 19th c.	В
	84	7	2A	291	Meadow St			Italianate, Gothic	Late 19th c.	В

Carver Historical Commission 9 Carver Preservation Plan 2008

# National Register Nominations

United States Department of the Interior

historic name Spring Hill Historic District

National Register of Historic Places

National Park Service

Registration Form

1. Name of Property

other names/site number 2. Location





This form is for use in nominating or requesting determinations for individual properties and dist Register of Historic Places Registration Form (National Register Bulletin 16A). Complete each the information requested. If any tien does not apply to the property being documented, enter classification, materials, and areas of significance, enter only categories and subcategories from tiens on continuation sheets (NFF Form 10-500a). Use a hypewarter, under processor, or compstreet & number County Rd (Rt. 6A), Discovery Hill Rd, Juniper Hill Rd, Qu

Sandwich - Town Center

### Community-Wide Preservation Plans

#### Town of Carver Preservation Plan 2008










CARVER HISTORICAL COMMISSION

Prepared by Eric Dray and Gretchen Schuler Preservation Consultants


#### Conservation of Documents






Conservation of Fragile Documents
Digitalization/Microfilm
Archival Storage

# **Educational Programs**



Chatham



Holliston