Local Historical Commissions at 50 Years






Town of Sandwich Historic Preservation Plan



June 2002





The Massachusetts Historical Commission

- Established in 1963 to identify, evaluate and protect the significant historic and archaeological assets of the Commonwealth.
- Staff at the MHC includes architectural historians, preservation planners, planners, archaeologists and architects.



Local Government Programs at the Massachusetts Historical Commission

Assisting all 351 Cities and Towns of Massachusetts in Community-Wide Historic Preservation Planning.

Primarily, the Local Historical Commissions.


A presentation on the History of Local Historic Preservation Efforts

1. Before Local Historical Commissions (and I mean way, way before) 2. Historic Preservation in the 1960s (it wasn't all peace, love and grooviness) 3. How Far We Have Come (as well as...the more things change, the more...)

1. Before Local Historical Commissions










Time Machine





Expertise

Flux Capacitor





Mid 19th Century

Who was the first Historic **Preservationist?**



Was it Ann Pamela **Cunningham?**

VIRTUAL MANSION TOUR

Mount Vernon Ladies' Association: A Brief I

ESTATE MAP

WHAT TO SEE & DO

NFORMATION

A Brief History Mount Vernon, the home of George Washington, is owned and maintained by the Mount Vernon Ladies' Association, the oldest national historic preservation organization in the United States. Founded by Ann Pamela Cunningham of South Carolina, the Association might never have come into existence were it not a tradition for ships to toll their bells when passing Mount Vernon. When in 1853 Miss Cunningham's mother was summoned to deck by such a bell, ringing in homage to the nation's first president, she was horrified at the sight of Washington's once grand house covered with peeling paint and overgrown weeds, its famous portico so dilapidated that it was propped up by a sailing mast. "I was painfully distressed," she later wrote to her daughter, "at the ruin and desolation of the home of Washington, and the thought passed through my



PRESERVING HIS ES

Mount Vernon Ladies Association

Did His. Preser n Efforts Really n. Creating Mr 1s?

Examples of 21st Century Historic Preservation Efforts

- Identifying Historic Resources
- Education about Historic Resources
- Advocating for Historic Resources
- Historic Property Stewardship
- Preventative Maintenance
- Rehabilitation of Historic Resources
- Adaptive Re-use of Historic Resources

Who was the first Historic **Preservationist?**




Could it have been someone 40, 000 years ago?



The Story of Tuthmosis and the Sphinx


Use Your Imagination!



Pausanias and his description of the Temple of Hera

Again, Use Your Imagination!







Time Machine

BACK TO MASSACHUSETTS!

Fairbanks House, Circa 1640 Dedham, MA





Mid 19th Century Stewardship

SAVE THE THERE IS TIME TET, ALTHOUGH THE WORE OF **DEMOLITION HAS COMM**

It is a question of some perplexity to decide how far it is wise or proper for the city government or for individuals to interfere to prevent the act of modern vandalism which demands the destruction of this precious relic; for that it is destroyed, in effect, if removed, we conceive admits of no question. Will it, or will it not, be a mitigation of the public disgrace to establish the house itself eisewhere as a perpetual monument of the proceeding.

Without wishing in the lenst degree to discourage the public spirit and the patriotism of those gentlemen in the City Conneil who are seeking at this moment to do the best thing they can for the presevation of the house, we still think it right that one preliminary appeal should be nucle to the present owners. They are gentlemen of wealth, they have made an honest purchase, and of course may plend that they have a right to do what they will with their own. It is with full recognition of their rights in this respect, and withal in the utmost kindness to them, that we would admonish them how dearly is purchased any good thing which costs the sacrifice of public associations so dear and so noble as those that cluster around the Hancock House.


These purchasers must at any rate be prepared to hear, during the whole of their lives and that of their remotest posterily, so long as any of them may live in the elegant modern palaces which shall suppliant the ancient structure, the frequent expression of public discontent. Argument may show them blameters, but scattment will ever condems the proceeding in which theirs will be perhaps the most innocent, but nevertheless the most permanent part. It is not offen that an opportunity fails to the yet of the purchasers of this estate. $\mathcal{P}_{w}(\mathcal{L}(\mathcal{A}_{w}) \subseteq \mathcal{L}, \mathcal{C}, \mathcal{D}_{w}(\mathcal{A}_{w}) \subseteq \mathcal{D}_{w}(\mathcal{A}_{w}$

1863





John Hancock Mansion









Paul Revere House



FAMOUS 225-YEAR-OLD LANDMARK THAT BOSTON SOON MAY KNOW NO MORE

Home of Paul Revere in Danger of Being Razed-Movement Afoot to Preserve It.




Regional Non-Profit Organizations



Society for the Preservation of New England Antiquities/ Historic New England 1910




Outdoor Living History Museums



Old Sturbridge Village 1946


Historic Deerfield 1952

Local Non-Profit Organizations





Local Historic Districts



Beacon Hill



Nantucket



2. Historic **Preservation in** the 1960s

A time of great change for historic preservation in Massachusetts and the nation.

Urban Renewal




The West End of Boston in this planning document is described as an "obsolete neighborhood."

Urban Renewal



The West End of Boston Before and After

Transportation Planning and Highway Expansion



1956 The Federal Aid Highway Act

Demolition of Neighborhoods for Transportation Projects

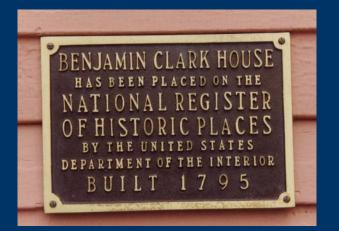


Massachusetts General Law Chapter 40 Section 8d

The state law establishing local historical commissions.

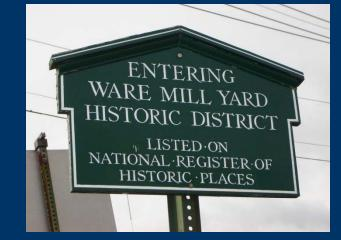



National Historic Preservation Act



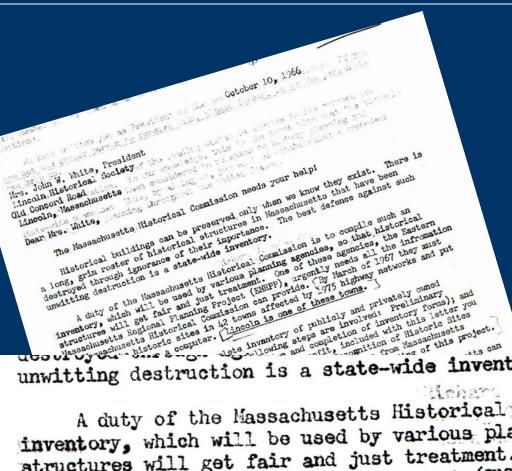


1966





Historic Property Survey





Highway Planning

unwitting destruction is a state-wide inventory. Repart H. Halma dea

A duty of the Massachusetts Historical Commission is to compile such an inventory, which will be used by various planning agencies, so that historical structures will get fair and just treatment. One of these agencies, the Eastern Massachusetts Regional Planning Project (EMRPP), urgently needs all the infromation the Massachusetts Historical Commission can provide. (By March of 1967 they must report on the historic sites in 42 towns affected by 1975 highway networks and put this information on a computer. [Lincoln is one of these towns.]

In order to compile a complete invantory of publicly and privately owned Collowing steps are involved: Preliminary

Historic Property Survey

Assessor's #

Town

FORM B - BUILDING

MASSACHUSETTS HISTORICAL COMMISSION MASSACHUSETTS ARCHIVES BUILDING 220 MORRISSEY BOULEVARD BOSTON, MASSACHUSETTS 02125



Sketch Map

Draw a map showing the building's location in relation to the nearest cross streets and/or major natural features. Show all buildings between inventoried building and nearest intersection or natural feature. Label streets including route numbers, if any, Circle and number the inventoried building. Indicate north.



Recorded by Kathleen Kelly Broomer Organization for Medfield Historical Commission Date (month/year) May 1999

> JUN 1 6 1999 MASS, HIST, LOMM

USGS Quad Area(s) Form

SUCAA

256 South Street Cyrus D. Strang House

residential

farm

22-30 Medfield 345

Medfield

neighborhood or village)



	maps and atlases
	No style, Colonial
luilder	
atorial.	

Revival

Foundation	granite
Wall/Trim	wood clapboard
Roof	asphalt shingle

Outbuildings/Secondary Structures

attached barn

Major Alterations (with dates)

dormers, entry porch on wing, porch addition (early 20C) Condition good

no ves Date likely 3rd quarter 19C Moved Acreage 40,011 square feet

Setting mix of historic and contemporary

residential development on town's major road to Norfolk

NEBEDFORD INVENTORY FORM B 2. Town MASSACHUSETTS HISTORICAL COMMISSION 118 WILSON ROAD Office of the Secretary, State House, Boston . OCT Jama Bacon-Gleason-Blodgett Homestead Present Cwner Mr. & Mrs. John T. Abbott Dwelling House Present Use Dwelling House (farm) Driginal Use Transitional Date c. 1740 Style Georgian jource of Date Deeds and Wills irchitect unknown d Moved Altered u a modern development one Detrimental Endangered NRIDD-4hzt-17 4. DESCRIPTION US65 WilminbTDN PIN FOUNDATION: High Regular None Material: Field stone w/granite block facing MATERIAL: Frame (Cover: Clapboard sides Stone (other) Ends (Brick) CHIMNEYS: 1 2 3(4) Center (End) Cluster Elaborate Irregular STORTES. 1(2) 3 4 Attached: (Ells) Stable Dependency PLAN: (Symmetrical) Asymmetrical (Simple) Complex Interior: Gallery/porch PORCHES: 1 2 3 4 Portico Balcony ROOF: Ridge Gambrel Flat Hip Mansard Tower Cupola Gables 1 2 3 4 Balustrade Grillwork Gable End: Front/Side Symmetrical/Asymmetrical Ornate Simple/Complicated FACADE: Cornice: (Simple/Ornate Narrow Wide) Deep/Shallow Dentils/Brackets Simple fanlight & pilasters with keystone top Entrance: (Front/Side (Centered) Double Features: Windows: Spacing (Regular/Irregular (Identical) Varied (12/12 lights Pilasters Quoins Obscured (clapboarding meets brick ends Corners: (Plain) semi-rustic plantings LANDSCAPING lawned, old stome walls none OUTBUILDINGS 6. Footage of structure from street 10 FI 5. Indicate location of site on map below Property has 125 feet frontage on street Recorder BEDFORD HISTORICAL For Burlinglen (Name of org Photo NOTE: Recorder should in written permission from Com scion or sponsoring organi-(See Reverse Side) zation before usi dis form.

Number of Local Historical Commissions Statewide



Who was the first local historical commission on Cape Cod?



TOWN OF HARWICH

office of Selectmen - Assessors - Boards of Health and Public Welfare

Milton H. Welt · Douglas Rockwood · Ralph U. Brett

HARWICH, MASSACHUSETTS

December 14, 1964

Anne R. Vardwell, Adm. Assistant Massachusetts Historical Commission State House Boston 63, Mass.

Dear Niss Wardwell:

Thank you for your letter of November 23, 1984.

The Harwich Historical Conmission was authorized by vote of

the Town under Article 56 of the 1966 Annual Town Meeting.

The members appointed by the Selectmen are as follows:

Helen R. Drake, Forest Street, Harwich - Term expires 1967 Alam T. Hunt, Main Street, Harwich Port - Term expires 1967 Hildred P. Paine, Parallel St., Harwich - Term expires 1968 Ralph W. Cashen, Pleasant Bny Ed., East Harwich - Term Expires 1966 Archilus H. Cahoon, Pleasant Lake Ave., Pleasant Lake Term expires 1965

Annie M. Nickerson, Main St., Harwich Port, Term Expires 1965 Mary D. Hentz, Willow St., West Harwich, Term expires

1965

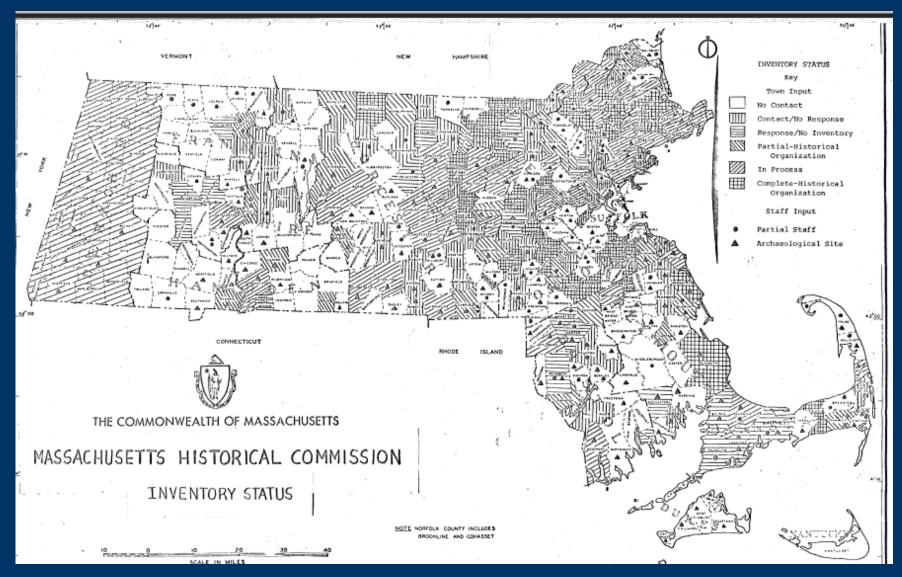
Mail &

Respectfully yours,

x + 1674

3. How Far We Have Come Since Local Historical Commissions Were Created.

Historic Property Survey



Inventory Status - 1973

Historic Property Survey

22-30

Town

FORM B - BUILDING

MASSACHUSETTS HISTORICAL COMMISSION MASSACHUSETTS ARCHIVES BUILDING 220 MORRISSEY BOULEVARD BOSTON, MASSACHUSETTS 02125



Sketch Map

Draw a map showing the building's location in relation to the nearest cross streets and/or major natural features. Show all buildings between inventoried building and nearest intersection or natural feature. Label streets including route numbers, if any. Circle and number the inventoried building. Indicate north.



Recorded by Kathleen Kelly Broomer Organization for Medfield Historical Commission Date (month/year) May 1999

> HIN 1 6 1999 MASS, HIST, JOMM

Assessor's # USGS Quad Area(s) Form # Medfield 345

SUCCAR

Medfield

neighborhood or village)

256 South Street

Cyrus D. Strang House

Present residential

Original farm

onstruction late 18th cent. (?), ca. 1820-1830s

- maps and atlases
- No style, Colonial Revival
- ct/Builder

Name

Exterior Material:

rm

- Foundation granite
- Wall/Trim wood clapboard
- Roof asphalt shingle

Outbuildings/Secondary Structures

attached barn

- Major Alterations (with dates)
- dormers, entry porch on wing, porch addition (early 20C)
- Condition good

no ves Date likely 3rd quarter 19C Moved Acreage

- 40,011 square feet
- Setting mix of historic and contemporary

residential development on town's major road to Norfolk

There are now well over 150,000 records within the MHC files.

Historic Property Survey

Massachusetts State Historic Preservation Plan 2011–2015



William Francis Galvin Secretary of the Commonwealth MASSACHUSETTS HISTORICAL COMMISSION 220 Morrissey Boulevard Boston, MA 02125

February 14, 2011

According to the **State Historic** Preservation Plan 2011-2015, over **5000 inventory forms** were added to the statewide historic properties inventory just from 2006 to 2010.

Computer Databases for Historic Property Survey

MHC Memo from 1965

Optical Co-incidence Retrieval System

Canad. Med. Ass. J. April 20, 1968, vol. 95

Fig. 1.—On the left is the card viewer with readout grid. Cards B 51 and Y 26 have been placed on it with two coincident holes visible at numbers 604 and 2469. To the right is shown the yellow, black, white and consonant cards in their holder.

"Cards are superimposed over each other, and light is shone through them. The points where light passes through refer you to the information that you desire."

Computer Databases

Massachusetts Cultural Resource Information System

MHC Home MACRIS Home		Log
Search by Location	MACRIS last updated on 3/29/2013 canned forms and photos now available for select	cted towns!
To begin your search, double click on the name of each town or city you want to include from the box labeled "Massachusetts Towns" (or highlight the twom and click the "Add to list" button). Your selection(s) will appear in the box on the right. To search the entire database, select "(All Towns)." To remove a town from your selection list, double click on its name in the box labeled "Your Selections" (or highlight the name and click "Remove from list").	Massachusetts Towns Towns listed in green have some scanned forms available. Hancock Hanson Hardwick Harvard Harwich Hatfield Haverhill Hawley Heath	Your Selection(s)
If you are searching on only one town, you can further narrow your search by selecting a particular neighborhood, street and/or street number.	Add to List Optional: Village/Neighborhood: Street No.: StreetName: MHC ID:	Remove from List
When you've finished your selections by location, click "Next" to continue. To start over, click "New Search."	New Search	Next

Massachusetts Cultural Resource Information System (MACRIS) now online and available to anyone in the world through the web.

Computer Database Available Online

Boston.com - Boston, ...

Below are the results of your search, using the following search criteria:

Town(s): Harwich

Resource Type(s): Building

For more information about this page and how to use it, click here

Inv. No.	Property Name	Street	Town	Year			
<u>HRW.424</u>		10 Island Pond Rd	Harwich	1900		INV	
<u>HRW.350</u>		Kelley St	Harwich	1920		INV	
<u>HRW.391</u>		448 Kelley St	Harwich				
<u>HRW.390</u>		498 Kelley St	Harwich				
<u>HRW.425</u>		63 Kendrick Rd	Harwich			INV	
<u>HRW.423</u>		260 Lothrop Ave	Harwich	1850	2	INV	
<u>HRW.312</u>		Lower County Rd	Harwich	1800		INV	
<u>HRW.354</u>	Pine Brook Lodge	Lower County Rd	Harwich	1880		INV	
<u>HRW.355</u>		Lower County Rd	Harwich	1800	24	INV	
<u>HRW.356</u>		Lower County Rd	Harwich	1920	-	INV	
<u>HRW.357</u>		Lower County Rd	Harwich	1920		INV	
<u>HRW.358</u>		288 Lower County Rd	Harwich	1700		INV	
<u>HRW.293</u>		Main St	Harwich	1800	10	INV	
<u>HRW.294</u>		Main St	Harwich	1800		INV	
<u>HRW.295</u>		Main St	Harwich	1880		INV	
Page 8 34	✓ Of Previous 15	Next 15					

502 Properties Found

National Register of Historic Places

In 1963, there was no such thing as the National Register of Historic Places.



THE REGISTRY OF NATIONAL HISTORIC LANDMARKS

National Register of Historic Places


Massachusetts State Historic Preservation Plan 2011–2015




William Francis Galvin Secretary of the Commonwealth MASSACHUSETTS HISTORICAL COMMISSION 220 Morrissey Boulevard Boston, MA 02125

February 14, 2011

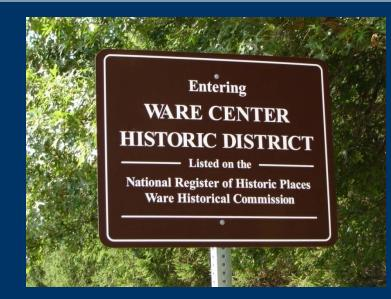
At the end of 2010, Massachusetts remained a national leader in the National Register program, with more than 3,800 listings since the start of the program in 1966, including close to 1,700 National Register Historic Districts and approximately 77,000 contributing resources.








Tools for Education











Tools for Advocacy









Historic Preservation Bylaws and Ordinances

Massachusetts Historical Commission William Francis Galvin Secretary of the Commonwealth

e Director of Local

hission, 220 Morrissev

Does Your Town Have a Demolition Delay Bylaw?



This man is for plan



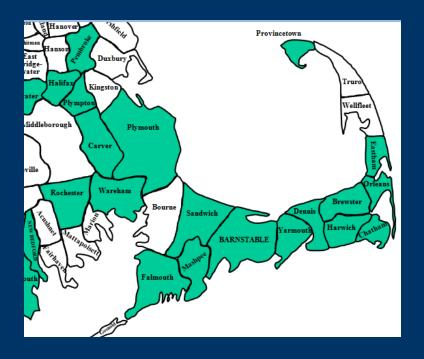
Demolition Delay Bylaws began around 1980.

MASSACHUSETTS HISTORICAL CONDESSION n Francia Gelvin, Secondary of the Community Manachurets Historical Commission many Blod Beaten, MA (01 25 www.ane.ane.en.us/mbe mbe@acc.ane.meus/607/03470

PRESERVATION THROUGH BYLAWS

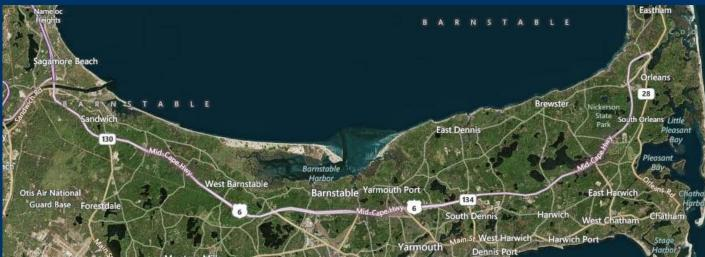
AND ORDINANCES

Historic Preservation Bylaws and Ordinances



Local Historic Districts

Old Kings Highway Historic District



Statewide Local Commission Association

The Statewide Historic Preservation Plan, 1979


Cultural Resources in Massachusetts A Model for Management

"The effectiveness of the [local] historical commissions as a group in influencing public policy suffers from the lack of a statewide association."

Massachusetts Historical Commission August 1979

Statewide Local Commission Association

The Statewide Historic Preservation Plan, 2011-2015



William Francis Galvin Secretary of the Commonwealth MASSACHUSETTS HISTORICAL COMMISSION 220 Morrissey Boulevard Boston, MA 02125

Even though there are nearly 3000 members that make up the commissions, they are not well represented.

Recommendation: Establish a statewide association of local historical and historic district commissions.

February 14, 2011


Local Historic Preservation Plans




Fitchburg Historic Preservation Plan from 1978.



THE NORTH ADAMS HISTORIC PRESERVATION PLAN



Local Historic Preservation Plans



Town of Sandwich

Historic Preservation Plan






June 2002



Comm

Sandwich 2002





Volume 1 Prepared for ttl architects and the Town of Barnstable Community Opportunities Group, Inc. June 2010

Local Commission Training Manuals



In preparation is a publication of the Massachusetts Historical Commission, of suggestions for local Historical Commissions. When it comes out, we shall send you copies.

Yours sincerely,

Richard M. Hale Jr.

Acting Chairman Massachusetts Historical Commission

Local Commission Training Manuals



Urban Renewal in Newburyport, MA

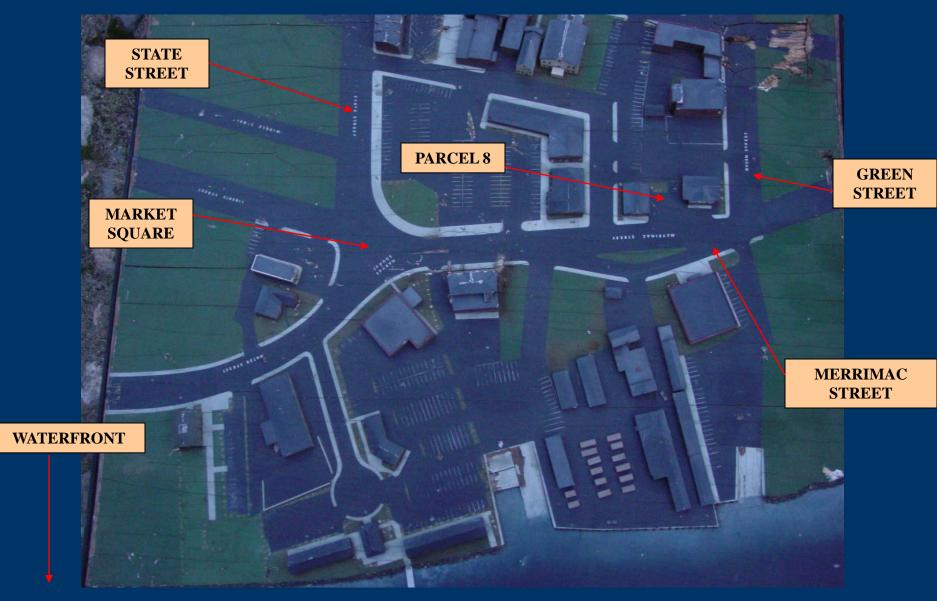
Walls Come Tumbling Down

Newburyport Renewal Opens New Vistas and Controversy



RUBBLE OF demolished brick buildings on Inn st., Newburyport, in view looking toward Market sq. and the waterfront. Many of the structures were built soon after great fire of 1811 wiped out much of the center of city. (Globe Photos by Phil Preston)

Newburyport, Massachusetts Urban Renewal Model



Newburyport, Massachusetts Today



Newburyport, Massachusetts Today



While the loss of historic resources continues on...



Demolished in March, 2012

Newbury doesn't have a demolition delay bylaw.

Imagine what our state would be like without the dedication of local historical commissions













A Thought for the Day



NEAR THIS SPOT SAMUEL WHITTEMORE, THEN 80 YEARS OLD, THEN 80 YEARS OLD, KILLED THREE BRITISH SOLDIERS APRIL 19,1775. NE WAS SHOT BAYONÈTED, BEATEN AND LEFT FOR DEAD, BUT RECOVERED AND LIVED TO BE 98 YEARS OF ACE.



Thank you, local historical commissions, for all your hard work!

